

419 Canyon Avenue, Suite 300
Fort Collins, Colorado 80521
(970) 221-6243
(800) 332-0950 (Colorado only)
FAX: (970) 416-2406
www.nfrmpo.org
www.smarttrips.org

#### **Technical Advisory Committee**

Dawn Anderson-Chair City of Evans Dennis Wagner—Vice Chair Town of Windsor Eric Bracke—Past Chair City of Greeley Stephanie Brothers, Town of Berthoud Jeff Bailey, City of Loveland Gary Carsten, Town of Eaton John Franklin, Town of Johnstown Eric Fuhrman, Town of Timnath John Holdren, Town of Severance Seth Hyberger, Town of Milliken Janet Lundquist, Weld County Suzette Mallette, Larimer County Jessicca McKeown, Town of LaSalle Karen Schneiders, CDOT Martina Wilkinson, City of Fort Collins

Aaron Bustow, FHWA
Amanda Brimmer, RAQC
Paul Lee, CDPHE
Gary Thomas, SAINT
Christopher Barnes, COLT
Will Jones, GET
Kurt Ravenschlag, Transfort
NoCo Bike & Ped Collaborative

#### **MPO Transportation Staff**

Terri Blackmore, Executive Director Becky Karasko, Regional Transportation Planning Director Aaron Buckley, Transportation Planner Alex Gordon, Transportation Planner II/ Mobility Coordinator Medora Kealy, Transportation Planner Jenna Levin, Transportation Planner

Town of Windsor Wi-Fi Username: Windsor-WLAN Password: Windsor@WLAN

## NFRMPO TECHNICAL ADVISORY COMMITTEE MEETING AGENDA

May 18, 2016 Windsor Community Recreation Center 250 N. 11<sup>th</sup> Street—Pine Room Windsor, Colorado

1:00 to 4:00 p.m.

- 1. Public Comment (2 minutes each)
- 2. Approval of April 20, 2016 Meeting Minutes (Pg. 2)

#### **CONSENT AGENDA:**

3. 2016 Q2 TIP Amendment (Pg. 9) Buckley

#### **ACTION ITEM:**

4. FY2017 UPWP (Pg. 12) Karasko

#### **OUTSIDE PARTNERS REPORTS (verbal):**

- 5. NoCo Bike Ped Collaborative
- 6. Regional Transit Items
- 7. Senior Transportation
- 8. Regional Air Quality Council

#### PRESENTATION:

9. Rural Regional Statewide Bus Network Plan Mike Timlin, CDOT

#### **DISCUSSION ITEMS:**

10. 2015 CMP Annual Report (Pg. 97)Kealy11. FY2020-2021 Call for Projects (Pg. 103)Gordon12. Non-Motorized Plan Update (Pg. 106)Buckley13. 2040 RTP Summary BrochureLevin

#### **REPORTS:**

NFRMPO Counter Program Update

Mobility Committee Updates

Roundtable

Buckley

Gordon/Karasko

All

#### **MEETING WRAP-UP:**

Final Public Comment (2 minutes each)
Next Month's Agenda Topic Suggestions

<u>TAC MEMBERS:</u> If you are unable to attend this meeting, please contact Becky Karasko at (970) 416-2257 or <a href="mailto:bkarasko@nfrmpo.org">bkarasko@nfrmpo.org</a>.

Thank you.

April 20, 2016 TAC Meeting Minutes

# MEETING MINUTES of the TECHNICAL ADVISORY COMMITTEE (TAC) North Front Range Transportation and Air Quality Planning Council

Windsor Recreation Center - Pine Room 250 North 11<sup>th</sup> Street Windsor, CO

> April 20, 2016 1:04 – 4:00

#### **TAC MEMBERS PRESENT:**

Dawn Anderson, Chair – Evans
Dennis Wagner, Vice-Chair – Windsor
Jeff Bailey – Loveland
Eric Bracke – Greeley
Amanda Brimmer – RAQC
Aaron Bustow – FHWA
Eric Fuhrman – Timnath
John Holdren – Severance
Seth Hyberger – Milliken
Janet Lundquist – Weld County
Suzette Mallette – Larimer County
Karen Schneiders – CDOT
Gary Thomas – SAINT
Martina Wilkinson – Fort Collins

#### **NFRMPO STAFF:**

Terri Blackmore Aaron Buckley Alex Gordon Becky Karasko Medora Kealy Jenna Levin

#### **TAC MEMBERS ABSENT:**

Stephanie Brothers – Berthoud Gary Carsten – Eaton John Franklin – Johnstown Jessica McKeown – LaSalle

#### IN ATTENDANCE:

Christopher Barnes – COLT
Marissa Gaughan – CDOT
Joe Garcia – CDOT
Will Jones – GET, Greeley Alternate
Major Tim Keeton – Colorado State Patrol
Rob Maron – Colorado State Patrol
Ryan Rice – CDOT
Kathy Seelhoff – CDOT
Jake Schuch – CDOT
Keith Wakefield – CDOT
Wade Willis – Windsor, NoCo Bike & Ped
Sarah Zarzecki – Stolfus & Associates, Inc.

#### CALL TO ORDER

Chair Anderson called the meeting to order at 1:04 p.m.

#### **PUBLIC COMMENT**

There was no public comment.

#### **APPROVAL OF THE March 16, 2016 TAC MINUTES**

Thomas stated the Strategic Action Plan Committee he is a member of is a subcommittee of the group appointed by the governor.

Bracke moved to approve the March 16, 2016 TAC meeting minutes as amended. Holdren supported the motion and it was approved unanimously.

#### **CONSENT ITEMS**

No items this month.

#### **ACTION ITEMS**

No items this month.

#### **OUTSIDE PARTNERS REPORTS (verbal)**

**Northern Colorado (NoCo) Bike & Ped Collaborative –** Willis reported on NoCo Bike & Ped's previous meeting, where the group discussed bicycle and pedestrian counters, and recapped the 2015 NoCo Bike & Walk Conference. The group plans to have a 2017 conference. Other topics discussed included trail user liability and the Non-Motorized Plan Table of Contents. The group expressed interest in being part of the steering committee for the Non-Motorized Plan and would like to assist with the Transportation Alternatives funding project selection.

**Regional Transit Items –** Jones stated the first regional route study meeting for the Greeley, Windsor, and Fort Collins route will be held the week after TAC.

**Senior Transit Items –** Thomas reported Fort Collins legislators will have a senior's issue forum on Saturday, April 23, 2016 and senior transportation will be included. He will be exhibiting the Mobility Committee Riders Guide.

**Regional Air Quality Council –** Brimmer stated the new photochemical modeling for the 2008 Ozone National Ambient Air Quality Standard (NAAQS) SIP (75 parts per billion (ppb)) was presented at the April RAQC Board meeting and is showing better model performance. Initial results show all monitors in the nonattainment area will be below the standard in the attainment year of 2017. Fort Collins west is modeled to be at 68 ppb and Greeley at 66 ppb which would also meet the new 2015 Ozone NAAQS (70 ppb).

Information was also presented to the RAQC Board in April on the Motor Vehicle Emissions Budgets (MVEB) chapter of the SIP. This included discussion on subregional budgets (separate sub-budgets are set for the northern and southern subregions) which DRCOG and NFRMPO must meet. RAQC is currently discussing the need for a safety margin in the MVEBs in the SIP.

For the May RAQC meeting, staff is drafting the Reasonably Available Control Measures (RACM) Analysis SIP chapter, which discusses all measures included in the SIP which are being implemented, but not in the SIP as federally enforceable, and other strategies evaluated as part of the RACM analysis. Through this analysis, various voluntary and mandatory control strategies were considered. The RAQC Subcommittees are hosting three meetings next week to discuss the RACM chapter and strategies still left on the table for the Subcommittees to continue investigating for a future SIP. The public is welcome to come to the meetings which include mobile sources on Monday, stationary sources on Tuesday, and transportation and land use on Thursday. The Air Pollution Control Division (APCD) is also holding meetings with major sources in the nonattainment area to discuss Reasonably Available Control Technology (RACT) to ensure all major sources are complying.

There will be a Modeling Forum held on May 4, at 7:45a.m. at the RAQC offices, which will be an indepth look at the modeling results. At the May 6 RAQC Board meeting, the Attainment Demonstration SIP chapter will be presented to RAQC, which will include the results from the photochemical modeling. Also at the May 6 meeting, the Contingency Measures SIP Chapter will be presented. This chapter will discuss Electricity Generating Utilities (EGU) emissions reduction projects slated to occur after the start of the 2017 ozone season, but before Dec. 31, 2017 can be used as additional emissions reduction if the region fails to attain by 2017. A Public Input Plan is being formally documented for this SIP process and the full draft of the SIP will be presented to the RAQC Board on June 3. It is anticipated the SIP will be endorsed by the RAQC Board at their June 30 meeting, at which point RAQC will provide it to the Air Quality Control Commission (AQCC) for a hearing in October.

The Mow-Down Pollution Program will be happening in northern Colorado April 30 to buy back gas powered mowers in an exchange for electric mowers.

Thomas and other members of RAQC wrote a letter to the editor rebutting an earlier Coloradoan article regarding meeting Ozone standards, which was published yesterday.

#### **PRESENTATION**

**Traffic Incident Management Program (TIMP)**— Major Tim Keeton introduced Ryan Rice, CDOT Director of Transportation Systems and Management who provided an introduction to Traffic Incident Management (TIMP). TIMP is a multi-agency program to help increase travel time reliability by reducing non-recurring delay, which improves transportation system capacity.

Traffic incidents account for 40 percent of urban and 50-60 percent of rural mobility issues. The return on investment for CDOT's Mile High Courtesy Patrol has had a benefit/cost ratio of 20 to 1, while the Highway Safety Improvement Program (HSIP) has a ratio near 2.5 to 1. Multi-agency incident clearance reduces clearance time by 30-50 percent. Each minute a lane is closed, the risk of a secondary crash increases by 2.8 percent and four minutes of delay are created. There have been two CSP officer deaths this year due to crashes and 38-42 patrol cars are totaled every year.

The CDOT TIMP has been in place for 10 years. There is a national goal of training 20 percent of staff on TIMP. CDOT has developed an executive steering committee and technical working groups to address specific issues. Developing computer-aided dispatch (CAD) integration, multi-agency MOUs, quick clearance legislation, and Standing Program Management Team (corridor teams) are some of the methods being implemented by CDOT.

Keeton stated group training ensures rapid execution. A March 23, 2013 crash involving 60 vehicles highlighted the need for coordination after reviewing participating agencies involvement and lack of communication. A video concerning a three vehicle crash on I-25 was shown to illustrate current interagency coordination.

Thomas asked if fatal accidents require additional time and Keeton stated they might require additional time collecting evidence for felony charges. Bustow asked if the delay statistics include the opposing direction; Rice was unsure. Wilkinson stated knowledge of traffic incidents is helpful for the City of Fort Collins to adjust traffic signal timing on local parallel facilities.

Ryan concluded with future goals which include creating a standing TIMP committee in each CDOT region; motorist assist programs; ensuring training opportunities are available for individuals; creating an inventory of TIMP policy restrictions and enabling items; prioritizing fiber optic lines to existing cameras to detect traffic incidents; and first responder training. Holdren asked if citizens are protected by the state's Quick Clearance Law if they help clear vehicles; Rice confirmed they are not protected.

**2013 Capital Improvement Plan (CIP) CDOT Flood Office Request** – Garcia asked for records regarding flood projects to ensure communities did not have projects in previous Capital Improvement Programs (CIP), which would make them ineligible for flood funding. Schneiders stated 2013 capital improvement project information is being requested by CDOT regarding the construction phase only. Blackmore inquired about eligibility for a previously planned resurfacing project. Garcia confirmed the reconstruction of the road would be funded, but the asphalt surface would not. Garcia stated Wakefield or Schneiders can be contacted regarding the projects. CDOT is trying to reduce a duplication of benefits. If the community does not have flood projects, they are not impacted. Deadline for submissions is May 18, for the FHWA Emergency Relief Program.

#### **DISCUSSION**

**CNG CMAQ Eligibility** – Bustow explained the three FHWA CMAQ eligibility factors for alternative fuel vehicles to receive full federal share (80/20 match) reimbursement. It requires the project to be transportation dominant, which means it is related to transportation (road system and activities), provides an air quality benefit (ozone reduction for the NFRMPO region), and provides mobility benefits (transit). General safety vehicles including law enforcement, fire, etc. and fleet vehicles are not eligible for full federal share reimbursement. FHWA relies on three documents to justify reimbursement: federal cost principles, CMAQ interim guidance, and the Federal Cost Principles and CMAQ Alternative Fuel Vehicles Projects memo. Generally, all alternative fuel vehicles are eligible for some funding from CMAQ.

Mallette asked if ozone should be the main focus of the alternative fuel vehicles. Bustow confirmed the precursor pollutants would be a focus of the effort. FHWA is open to consultation before a project to

discuss eligibility. Lundquist stated vehicle use may be unknown before applying for the vehicle. Blackmore asked if CDOT will need to guarantee small communities will pay if it is determined that the vehicles are only eligible for incremental costs. Schneiders stated small agencies will most likely have a good idea of vehicle use.

**FY2017 UPWP Topics** – Blackmore stated she will not be at the May TAC meeting and wanted to bring everyone information to-date. This is the first draft of the UPWP and the budget portion will be going to the Finance Committee next month. Consultants and travel expenses will specifically be called out in this UPWP. A small amount of STP Metro funding will be used to maximize CMP, Freight Plan, TIP, and Call for Projects work tasks. VanGo was not included as part of the NFRMPO budget because it is a separate enterprise fund, but will be in the final document. The only new task is the Non-Motorized Plan.

Bracke asked which community will receive help with a local plan. Blackmore confirmed Loveland asked for assistance and the request will be sent to Council. Schneiders requested plan debriefings as they would be helpful in the future. Holdren will discuss the Severance Plan at a future meeting. Questions or comments on the UPWP should be directed to Karasko or Blackmore by Friday, May 6.

Bracke asked if NFRMPO staff spent money on the Non-Motorized Plan, Blackmore confirmed staff have spent money this year. Blackmore asked if the group would approve the NoCo Bike & Ped Collaborative acting as a steering committee for the Non-Motorized Plan again. TAC approved. Senior representation at NoCo Bike & Ped was requested. Mallette stated she would like to keep the adopted regional non-motorized corridors, Blackmore confirmed they would remain.

**2016 Q2 TIP Amendments** – Buckley described the FASTER Safety funds for low emission vehicles and NFRMPO vanpool replacements, FTA §5307 and FTA §5339 funds for Greeley Evans Transit 2016 operations, and FTA §5310 funds for Johnstown Senior Center vehicle replacement. There were no comments.

**FY2020-2021 Call for Projects** – Gordon stated staff will be holding a Call for Projects this summer with the same application process used in 2014. Funding pools have been updated due to the FAST Act. The Surface Transportation Program (STP) is now labeled the STP Block Grant (STPBG) and the Transportation Alternatives Program is now labeled Transportation Alternatives. Gordon requested TAC concurrence on targets for funding pools for CMAQ. The proposal for CMAQ is 40 percent transit, 30 percent CNG vehicle replacement, and 30 percent traffic signals and any left-over funds from CNG would be put towards transit. Bracke stated he would like clarification about previous funding and requested 30 percent of traffic signals funding to be used for all ITS projects.

Lundquist stated she would like to have a discussion before unspent funds are automatically diverted to transit. Mallette stated in the past CMAQ did not want the MPO to assign money, but rather to look at the maximum emission reduction. Blackmore stated they were target pools and not allocations. Bustow responded FHWA is not against the percentages if emissions benefits are included in the scoring. Mallette stated in the past smart trip lanes had very limited air quality benefits, but asked if TAC members would be required to fill the project percentages. Blackmore replied the goal is to ensure a variety of project submissions.

Lundquist stated staff should rank projects and set targets for where funding is spent rather than have requirements. Martina stated in the past CMAQ has been used for air quality benefits or multi-modal and there needs to be a construction category. Blackmore confirmed the funds could be used for construction.

Mallette stated more project types are eligible, these are only the three that were applied for in the last call. Lundquist stated she would like 30 percent to CMAQ, 30 percent to transit, 20 percent to ITS, and 20 percent to construction. Mallette stated staff should assign project entry percentages once they are received. Blackmore stated targets need to be set to ensure all projects are in one category. Wilkinson stated TAC members should look at eligibility and set categories based on their needs. Blackmore stated it needs to be complete in a month.

Bracke asked if CMAQ funds could be used to hire personnel to start a bicycle program. Bustow stated hiring a bicycle coordinator would not be covered. Jones expressed interest in previous allocation amounts for vehicle reimbursement. Blackmore stated local and federal estimates came in before the meeting. The estimates provided are very conservative and waiting too long would result in losing out on funds.

Gordon asked TAC if they would like to have NoCo Bike & Ped recommend Transportation Alternatives projects to TAC. Lundquist said she was happy with the program. Blackmore reminded TAC that other groups can also submit for the funding. Martina stated interested groups should also submit.

Gordon asked if the most recent population from DOLA should be used to set up a large and a small community targets like the 2014 call. Lundquist requested staff examine estimates and report on any major changes. TAC agreed to use the same processes and look at CMAQ and population more closely. Schneiders stated she would like meeting dates as soon as possible. Martina stated TAC needs a general schedule to make sure things are submitted in a timely fashion. Mallette asked if we could put a pool in the TIP to hold out for the project selection to be dropped into later this fall.

**2015 CMP Annual Report** – Buckley stated the Annual Report uses the 2015 Congestion Management Process as a basis for the document. It fulfills the federal requirements for periodic assessment of CMP performance measures. Data is currently available for four of the six presented measures. The report is focused on the Regionally Significant Corridors (RSCs). The NFRMPO purchased nine vehicle travel time collectors for Fort Collins, Greeley, and Loveland to assist with the report.

Kealy stated the 2010 CMP was used in the past, and the 2015 CMP will now be used to guide the Annual Report. The NFRMPO will not use the previous 18 performance measures and have selected six measures. Two measures do not currently have any data, but should have information by the completion of the report. The target for the Travel Time Index established in the 2040 Regional Transportation Plan is 2.5. Anything below 2.0 is considered not congested, 2.0-2.49 is congesting, and anything 2.5 and greater is congested. CDOT is using Planning Time Index to measure travel time reliability, which describes congestion at the 95<sup>th</sup> percentile. CDOT's targets are 1.25 for freeways or NHS and 1.08 for non-NHS facilities.

A copy of the Notice of Proposed Rulemaking (NPRM) regarding MAP-21 congestion performance measures was released on April 18. It is open for comments starting Friday. The level of travel time reliability is a measure which is being offered in the NPRM. Mallette asked if there is a conflict between CDOT and the NFRMPO targets. Blackmore stated the NFRMPO will need to be in line with CDOT's target for the 2045 RTP.

TAC discussed concerns about the lack of congested segments. Bracke stated Greeley's traffic volumes are increasing 1.5 to 2 percent a year. Kealy stated the target for VMT is the change in VMT should not be higher than the change in population. Staff is seeking feedback on which data source to use for VMT.

For transit measures fixed route revenue hours per capita within service area will be calculated. Transit ridership increased by 11 percent. The CMP Annual Report will also include a number of items to provide context for congestion in the region. Kealy requested information about clarifying transit measures regarding fuel efficiency.

Bracke requested to see the CMP brochure again next month. Martina asked what staff will do with the collected information. Blackmore stated this is a federally required report, but there will be work before this will be useful. Mallette asked if there were any ramifications for the CMP. Blackmore stated it might still be too new for people to know exactly where it would be used. Blackmore stated TAC has time before the federal government establishes measures, which CDOT will use to set targets and then the NFRMPO will set targets. Bracke stated he is not comfortable approving a Report where congestion levels are wrong. He does not want to put out a report which shows the tools are not working. Blackmore stated the NFRMPO will evaluate the data using CDOT's standards and then re-run the model. TAC requested maps of the Travel Time Index using CDOT's target before the next TAC meeting.

#### **REPORTS**

**NFRMPO Counter Program Update** – Buckley discussed the upcoming NFRMPO-sponsored mobile bicycle and pedestrian counter training with JAMAR on April 26, 2016 at 9:00 a.m. at the NFRMPO offices. Installation of the permanent counters will occur on April 26 at the River Bluffs location in Larimer County and on April 27 at the Rover Run Dog Park. Both locations are on the Poudre River Trail.

**TIP Administrative Modification Updates –** Buckley discussed the modifications to the TIP, as included in the TAC packet. There were no comments.

**Mobility Committee Update –** Gordon provided the meeting times and Karasko stated the group would be talking about goals for the year in May.

#### ROUNDTABLE

Karasko stated the newsletter and VanGo metrics are available. The FASTLANE project application was submitted on April 13. Train horn rule information will be distributed and comments will be collected by the NFRMPO for submission.

Schneiders stated the inactives reports was included in the packet and a number of CDOT, Fort Collins, Evans, the pedestrian bridge and Laporte bypass projects are in the red. Please submit any bills to CDOT. Mike Crow's retirement coffee is on April 22, 2016.

Mallette stated county commissioners adopted a strategic plan in 2013 to look at senior populations in unincorporated Larimer County. They also applied for a Transit for all Community Transportation Association of American funding and should hear in May about the awards. She noted that they are also examining work currently underway and completing a survey and focus groups.

Blackmore stated Gordon will be working on a coordinated human services plan this fall.

Hyberger stated the Milliken Johnstown trail is nearing completion and they are annexing a nearby road.

Fuhrman stated Timnath has the next section of the Harmony road widening out to bid and should be under construction in June. Project includes improving railroad crossing and adding a grade separated trail.

Mallette stated CDOT has the crossroads bridge and climbing lane scheduled for construction this year. Schneiders stated US34 in the canyon will be receiving work after July 4.

#### **MEETING WRAP-UP**

**Final Public Comment –** There was no final public comment.

#### Next Month's Agenda Topic Suggestions -

Anderson asked Bracke if he would like to present next month on the Adaptive Signals. Bracke agreed to present.

Blackmore stated Mike Timlin will be presenting on regional busing. Jones stated CDOT is subsidizing Greyhound and other bus services.

Meeting adjourned at 4:00 p.m.

#### Meeting minutes submitted by:

Aaron Buckley, NFRMPO Staff

The next meeting will be held at 1:00 p.m. on Wednesday, May 18, 2016 at the Windsor Recreation Center, Pine Room.

CONSENT ITEM: 2016 Q2 TIP Amendment

### AGENDA ITEM SUMMARY (AIS)

North Front Range Transportation & Air Quality Technical Advisory
Committee (TAC)



|  | • ,   |               |
|--|---|---------------|
| Meeting Date   | Agenda Item                                   | Submitted By  |
| May 18, 2016   | 2016 Q2 TIP Amendment **CONSENT**             | Aaron Buckley |
| Objective/Request A  | ction   |               |
| To recommend approximate Evans Transit (GET) 2 Collins match for low replacements; and FT replacement. | □ Report □ Work Session □ Discussion ★ Action |               |
| Mari Dalata  |   |               |

#### Key Points

GET is requesting a TIP amendment to add the following projects and funding the FY2016-2019 TIP:

• FTA §5307 funds for ADA Operations, ADA Bus, Demand Response Operations, Fixed Route Operations, Bus Stop Improvements, and Preventative Maintenance.

CDOT's Division of Transit and Rail is requesting a TIP amendment to add the following projects and funding into the FY2016-2019 TIP for NFRMPO member communities:

- FASTER Safety funds for Fort Collins match for low emissions vehicles
- FASTER Safety funds for NFRMPO vanpool replacements
- FTA §5310 funds for Johnstown Senior Center vehicle replacement
- FTA §5339 funds for GET bus replacements and a maintenance lift

#### Committee Discussion

TAC discussed the 2016 Q2 TIP Amendment at their April 20, 2016 meeting and Council discussed the amendment at their May 5, 2016 meeting. No additional comments were provided.

#### Supporting Information

#### FTA §5307 – Urbanized Area Formula Funding Program

FTA §5307 makes Federal resources available to urbanized areas and to Governors for transit capital and operating assistance in urbanized areas and for transportation-related planning. An urbanized area is an incorporated area with a population of 50,000 or more designated as such by the US Department of Commerce, Bureau of the Census.

#### FTA §5310 – Enhanced Mobility of Seniors and Individuals with Disabilities

The purpose of FTA §5310 is to improve mobility for seniors and individuals with disabilities by removing barriers to transportation service and expanding transportation mobility options. Eligible recipients include States, with apportionments to rural and small urban areas (UZAs).

#### FTA §5339 – Alternatives Analysis Program

The objective of FTA §5339 is to assist in financing the evaluation of all reasonable modal and multimodal alternatives and general alignment options for identified transportation needs in a particular, broadly defined travel corridor.

#### FASTER – Safety Funds

Support the construction, reconstruction, or maintenance of projects that the state Transportation Commission, a county, or municipality determine are needed to enhance the safety of a state highway, county road, or city street.

List of projects to be amended in the FY2016-2019 TIP:

| Funding<br>Program | Sponsor   | Projects                                    | FY16<br>(Federal Only) |  |
|--------------------|-----------|---|------------------------|--|
| FTA §5307          | GET       | GET 2016 ADA Operations 80/20               | \$213k                 |  |
| FTA §5307          | GET       | GET 2016 ADA Operations 50/50               | \$18k                  |  |
| FTA §5307          | GET       | GET 2016 ADA Bus 80/20                      | \$77k                  |  |
| FTA §5307          | GET       | GET 2016 Demand Response Operations 50/50   | \$35k                  |  |
| FTA §5307          | GET       | GET 2016 Fixed Route Operations 50/50       | \$778k                 |  |
| FTA §5307          | GET       | GET 2016 Bus Stop Improvements 80/20        | \$80k                  |  |
| FTA §5307          | GET       | GET 2016 Preventative Maintenance 80/20     | \$925k                 |  |
| FTA §5339          | GET       | Bus Replacements                            | \$417k                 |  |
| FTA §5339          | GET       | Maintenance Lift                            | \$235k                 |  |
| FTA §5310          | Johnstown | Johnstown Senior Center Vehicle Replacement | \$64k                  |  |

| Funding<br>Program | Sponsor      | Projects                         | FY16<br>(State Only) |
|--------------------|--------------|----------------------------------|----------------------|
| FASTER             | Fort Collins | Match for Low Emissions Vehicles | \$200k               |
| FASTER             | NFRMPO       | Vanpool Replacements             | \$186k               |

#### Advantages

Recommendation from the TAC to the NFRMPO Planning Council will help ensure available funds are assigned to projects in a timely manner and the FY2016-2019 TIP remains fiscally constrained.

#### Disadvantages

None noted.

#### Analysis/Recommendation

Staff supports TAC recommendation that Planning Council amend the FY2016-2019 TIP to include FTA §5307, FTA §5310, FTA §5339, and FASTER projects.

#### Attachment

2016 Q2 Policy Amendment Form

#### FY 2016 through 2019

#### TRANSPORTATION IMPROVEMENT PROGRAM (TIP)

North Front Range Transportation & Air Quality Planning Council

#### Policy Amendment Request #2016-Q2

Submitted to: CDOT Prepared by: Aaron Buckley DATE: 4/12/2016

| Project Type                      | NFR TIP Number         | Project Description/Location   | Project Sponsor                     | Improvement Type | Source of Funds | Funding Type/ Program | FY 16     | FY 17     | FY 18 | FY 19 | TOTAL<br>FY 16-19 |
|-----------------------------------|------------------------|--|-------------------------------------|------------------|-----------------|-----------------------|-----------|-----------|-------|-------|-------------------|
| FASTER Safety                     |                        |  |                                     |                  |                 |                       |           |           |       |       | FT 16-18          |
| New Entry                         | 2017-016               | Match for Low Emissions Vehicles   | Fort Collins                        | Vehicle Purchase | State           | FASTER                |           | 200       |       |       | 20                |
|                                   |                        |  |                                     |                  | Local<br>Total  |                       | 0         | 50<br>250 | 0     |       | ) 25              |
| REASON:                           | Match for Low Emis     | ssions Vehicles - FY17 FASTER Local  |                                     |                  | Total           |                       |           | 200       |       |       |                   |
| New Entry                         | 2017-017               | Vanpool Replacements   | NFRMPO                              | Vehicle Purchase | State           | FASTER                |           | 186       |       |       | 18                |
|                                   |                        |  |                                     |                  | Local<br>Total  |                       | 0         | 232       | 0     |       | 23                |
| REASON:                           | Vanpool Replaceme      | ents - FY17 FASTER Statewide   |                                     |                  | Total           |                       |           | 202       |       |       | 20.               |
| - ::                              |                        |  |                                     |                  |                 |                       |           |           |       |       |                   |
| Transit 5307: Urbanized New Entry | 2016-039               | GET 2016 ADA Operations 80/20  | Greeley-Evans                       | Operations       | Federal         | FTA 5307              | 213       |           |       |       | 21:               |
| New Entry                         | 2010-039               | GET 2016 ADA Operations 60/20  | Greeley-Evans                       | Operations       | Local           | FTA 5307              | 53        |           |       |       | 5                 |
|                                   |                        |  |                                     |                  | Total           |                       | 266       | 0         | 0     | -     | ) 26              |
| REASON:                           | Annual 5307 Fundii     | ng   |                                     |                  |                 |                       |           |           |       |       |                   |
| New Entry                         | 2016-040               | GET 2016 ADA Operations 50/50  | Greeley-Evans                       | Operations       | Federal         | FTA 5307              | 18        |           |       |       | 18                |
|                                   |                        |  |                                     |                  | Local           |                       | 18        |           |       |       | 18                |
|                                   |                        |  |                                     |                  | Total           |                       | 36        | 0         | 0     |       | 3                 |
| REASON:                           | Annual 5307 Funding    | -  |                                     |                  |                 |                       |           |           |       |       |                   |
| New Entry                         | 2016-041               | GET 2016 ADA Bus 80/20   | Greeley-Evans                       | Bus Purchase     | Federal         | FTA 5307              | 77        |           |       |       | 7                 |
|                                   |                        |  |                                     |                  | Local           |                       | 19        |           |       |       | 1                 |
| DEAGON                            | Annual 5307 Fundii     |  |                                     |                  | Total           |                       | 96        | 0         | 0     | -     | 9                 |
| REASON:                           | 2016-042               | GET 2016 Demand Response Operations 50/50  | Greeley-Evans                       | Operations       | Federal         | FTA 5307              | 35        |           |       |       | 3:                |
| New Entry                         | 2010-042               | GET 2016 Demand Response Operations 50/50  | Greeley-Evans                       | Operations       | Local           | FTA 5307              | 35        |           |       |       | 3:                |
|                                   |                        |  |                                     |                  | Total           |                       | 70        | 0         | 0     |       | ) 7               |
| REASON:                           | Annual 5307 Fundii     | ng   |                                     |                  |                 |                       |           |           |       |       |                   |
| New Entry                         | 2016-043               | GET 2016 Fixed Route Operations 50/50  | Greeley-Evans                       | Operations       | Federal         | FTA 5307              | 778       |           |       |       | 77                |
| -                                 |                        |  |                                     |                  | Local           |                       | 778       |           |       |       | 778               |
|                                   |                        |  |                                     |                  | Total           |                       | 1,556     | 0         | 0     | (     | 1,55              |
| REASON:                           | Annual 5307 Funding    |  |                                     |                  |                 |                       |           |           |       |       |                   |
| New Entry                         | 2016-044               | GET 2016 Bus Stop Improvements 80/20   | Greeley-Evans                       | Bus Stop         | Federal         | FTA 5307              | 80        |           |       |       | 81                |
|                                   |                        |  |                                     | Improvements     | Local           |                       | 20        |           |       |       | 21                |
| REASON:                           | Annual 5307 Fundii     | na   |                                     |                  | Total           |                       | 100       | 0         | 0     |       | 10                |
| New Entry                         | 2016-045               | GET 2016 Preventive Maintenance 80/20  | Greeley-Evans                       | Preventive       | Federal         | FTA 5307              | 925       |           |       |       | 92                |
| New Litty                         | 2010-043               | GET 2010 Freventive Maintenance 00/20  | Greeley-Evans                       | TTCVCHAVC        | Local           | 1 1A 3307             | 231       |           |       |       | 23                |
|                                   |                        |  |                                     |                  | Total           |                       | 1,156     | 0         | 0     | (     | 1,15              |
| REASON:                           | Annual 5307 Fundii     | ng   |                                     |                  |                 |                       |           |           |       |       |                   |
|                                   |                        |  |                                     |                  |                 |                       |           |           |       |       |                   |
|                                   |                        | ons & Persons with Disabilities  |                                     |                  |                 |                       |           |           |       |       |                   |
| New Entry                         | 2016-047               | Johnstown Senior Center Vehicle Replacement  | Johnstown                           | Vehicle Purchase | Federal         | FTA 5310              | 64        |           |       |       | 6-                |
|                                   |                        |  |                                     |                  | Local<br>Total  |                       | 16<br>80  | 0         | 0     |       | ) 8               |
| REASON:                           | Vehicle Replaceme      | ent for Johnstown Senior Center - FY16 FTA 5310 Transportation   | o for Elderly Persons & Persons wit | h Disahilities   | Total           |                       | 00        |           |       |       | , 0               |
| KENOON.                           | Tornoro Hopiacomo      | in to committee in committee in the comm | The Eldery Forcerie a Ferencia III. | 1 Diodomaio      |                 |                       |           |           |       |       |                   |
| Transit 5339: Bus and E           | Bus Facilities Program |  |                                     |                  |                 |                       |           |           |       |       |                   |
| New Entry                         | 2016-048               | Bus Replacements   | Greeley-Evans                       | Vehicle Purchase | Federal         | FTA 5339              | 417       |           |       |       | 41                |
|                                   |                        |  |                                     |                  | Local           |                       | 104       |           |       |       | 104               |
|                                   |                        | 4.057.574.574.500.0  |                                     |                  | Total           |                       | 521       | 0         | 0     |       | 52                |
| REASON:                           |                        | for GET - FY16 FTA 5339 Small Urban  |                                     |                  |                 |                       |           |           |       |       |                   |
| New Entry                         | 2016-049               | Maintenance Lift   | Greeley-Evans                       | Maintenance      | Federal         | FTA 5339              | 235       |           |       |       | 23                |
|                                   |                        |  |                                     | Purchase         | Local<br>Total  |                       | 59<br>294 | 0         | 0     |       | 59<br>) 29        |
|                                   |                        |  |                                     |                  |                 |                       |           |           |       |       |                   |

ACTION ITEM: FY2017 UPWP



419 Canyon Avenue, Suite 300 Fort Collins, Colorado 80521 FAX: (970) 416-2406 www.nfrmpo.org www.smarttrips.org

MPO Planning Council

Mayor Pro-Tem Gerry Horak- Chair City of Fort Collins Kevin Ross- Vice Chair Town of Eaton Mayor Pro-Tem Jan Dowker Kevin Ross Mayor John Morris City of Evans Mayor Pro-Tem Gerry Horak Town of Garden City Mayor Tom Norton City of Greelev Troy Mellon Town of Johnstown Commissioner Tom Donnelly Larimer County Paula Cochran Town of LaSalle Jordan Jemiola Town of Milliken Mayor Don Brookshire Town of Severance Town of Timnath Commissioner Sean Conway- Past Chair Weld County Mayor John Vazquez

CDPHE- Air Pollution Control Division Kathy Gilliland Transportation Commission

#### MPO Staff

Executive Director Becky Karasko Regional Transportation Planning Director Administrative Director Crystal Hedberg Finance Manager

#### Memorandum

To: **NFRMPO Technical Advisory Committee** 

Terri Blackmore From:

Date: May 11, 2016

Re: **FY 2017 Unified Planning Work Program** 

#### **Background**

The NFRMPO staff provided a draft copy of the budget and work tasks at the April 20, 2016 TAC meeting. STAFF requested that TAC members provide any concerns, comments or suggestions by May 6. No changes were requested. The Budget will go to the Finance Committee on May 19 for their recommendation. The FY 2017 will go to Planning Council for their approval at their June 2 meeting to allow CDOT and FHWA approval prior to October 1, 2016.


#### Action

NFRMPO staff requests TAC recommend approval of the FY 2017 UPWP pending Finance Committee approval and recommendation of the budget on May 19, 2016.

# FY2016 Unified Planning Work Program

NFRMPO
NORTH
FRONT RANGE
METROPOLITAN
PLANNING
ORGANIZATION

North Front Range Metropolitan Planning Organization





# FY2017 UNIFIED PLANNING WORK PROGRAM

#### Prepared by:

#### **NFRMPO**

419 Canyon Ave, Suite 300

Fort Collins, CO 80521

#### with assistance from

#### Colorado Department of Transportation

Preparation of this document has been financed in part through grants from the Federal Highway Administration, the Federal Transit Administration, the Colorado Department of Transportation and the local member communities of the North Front Range MPO.

June 2016

#### NORTH FRONT RANGE METROPOLITAN PLANNING COUNCIL

Gerry Horak, Chair Mayor Pro Tem, City of Fort Collins

Kevin Ross, Vice-Chair, Mayor, Town of Eaton

Sean Conway, Immediate Past-Chair Commissioner, Weld County

Jennifer Baker, Trustee, Town of Berthoud

John Morris, Mayor, City of Evans

No appointed member, Town of Garden City

Tom Norton, Mayor, City of Greeley

Troy Mellon, Councilman, Town of Johnstown

Paula Cochran, Trustee, Town of LaSalle

Joan Shaffer, Councilwoman, City of Loveland

Linda Measner, Trustee, Town of Milliken

Don Brookshire, Mayor, Town of Severance

Paul Steinway, Councilman, Town of Timnath

Kristie Melendez, Mayor, Town of Windsor

Tom Donnelly Commissioner, Larimer County

Chris Colclasure, APCD Planning & Policy Program

Manager, CDPHE

Kathy Gilliland, Transportation Commission

## TABLE OF CONTENTS

| LIST OF APPENDICES   | i  |
|--|----|
| LIST OF FIGURES  | i  |
| LIST OF TABLES   | i  |
| PROSPECTUS   | 1  |
| INTRODUCTION   | 1  |
| PURPOSE AND PROCESS  |    |
| PLANNING ISSUES  |    |
| FIXING AMERICA'S SURFACE TRANSPORTATION (FAST) ACT         | 4  |
| U.S. CONGRESSIONAL DISTRICT                                |    |
| COLORADO DEPARTMENT OF TRANSPORTATION                      |    |
| IMPLEMENTATION OF THE NORTH I-25 EIS                       |    |
| LEAD AIR QUALITY PLANNING AGENCY DESIGNATION               | 7  |
| ECONOMIC DEVELOPMENT                                       |    |
| VETERANS, SENIORS, AND PEOPLE WITH DISABILITIES            | 8  |
| CHANGING DEMOGRAPHICS                                      |    |
| TRANSPORTATION FUNDING                                     | 10 |
| FY 2015-2016 ACTIVITIES                                    |    |
| PLANNING ACTIVITIES  | 13 |
| IMPLEMENTATION ACTIVITIES                                  |    |
| UNIFIED PLANNING ACTIVITIES                                |    |
| SUMMARY  | 17 |
| I. MONITORING  | 23 |
| 1.1 DATA COLLECTION AND ANALYSIS                           | 23 |
| 1.2 SAFETY AND SECURITY                                    |    |
| 1.3 LOCAL PLAN REVIEWS                                     | 26 |
| 1.4 CONGESTION MANAGEMENT PROCESS (CMP) ANNUAL REPORT      | 27 |
| II. PLAN DEVELOPMENT                                       |    |
| 2.1 REGIONAL TRANSPORTATION PLAN (RTP) MANAGEMENT          | 29 |
| 2.2 NON-MOTORIZED PLAN                                     |    |
| 2.3 LAND USE & TRANSPORTATION MODELS MANAGEMENT            | 33 |
| 2.4 LOCAL TRANSPORTATION PLAN                              | 35 |
| 2.5 FREIGHT PLAN   | 37 |
| 2.6 PLANNING COUNCIL AND TRANSPORTATION ADVISORY COMMITTEE |    |
| (TAC) SUPPORT  | 39 |
| 2.7 UNIFIED PLANNING WORK PROGRAM (UPWP)                   | 41 |
| III. PLANNING SERVICES                                     | 43 |
| 3.1 LOCAL ASSISTANCE                                       | 43 |
| 3.2 OUTREACH/COMMUNICATIONS                                | 45 |
| IV. PLAN IMPLEMENTATION                                    | 47 |
| 4.1 PROJECT ASSISTANCE                                     | 47 |
| 4.2 TRANSPORTATION IMPROVEMENT PROGRAM (TIP)               |    |
| 4.3 FEDERAL FUNDS MANAGEMENT                               |    |
| 4.4 MOBILITY MANAGEMENT                                    | 52 |

| V. ADMINISTRATION                           | 54                           |
|---|------------------------------|
| 5.1 PROGRAM MANAGEMENT                      |                              |
| 5.2 GRANT REPORTING AND MANAGEMENT          | 56                           |
| 5.3 HUMAN RESOURCES/IT                      | 58                           |
| VI. OPERATIONS                              |                              |
| 6.1 VANPOOL SERVICES                        |                              |
| 6.2 VANGO <sup>TM</sup> MARKETING           |                              |
| 6.3 VEHICLE ACQUISITION AND MANAGEMENT.     |                              |
| 6.4 VANGO <sup>TM</sup> GRANT MANAGEMENT    |                              |
| 6.5 VANGO™ GRANT REPORTING                  | 68                           |
| LIST OF APPENDIC                            | CES                          |
| Appendix A – CDOT Work Tasks                | 70                           |
| Appendix B – Budget Amendments              | 74                           |
| Tippendix B Budget Timendinents             | <i>y</i>                     |
| LIST OF FIGURE                              |                              |
| Figure 1: North Front Range MPO Area        | 2                            |
| Figure 2: NFRMPO Planning Relationships     | 3                            |
| Figure 3: Colorado Congressional Districts  |                              |
| Figure 4: CDOT 2013 Regions                 |                              |
| LIST OF TABLES                              |                              |
|   |                              |
| Table 1: NFRMPO 2016 Budget                 | 19                           |
| Table 2: VANGO 2016 Budget                  | 21                           |
| Table 3: FY2016 NFRMPO Cost Allocation Plan | Error! Bookmark not defined. |
| Table 4: 2016 Budget Amendments             | 75                           |

#### **PROSPECTUS**

#### **INTRODUCTION**

The North Front Range Transportation and Air Quality Planning Council (NFRT & AQPC) was officially formed on January 27, 1988. It was designated as the Metropolitan Planning Organization (MPO) for transportation planning on June 28, 1988, and as the Lead Planning Agency for carbon monoxide (CO) air quality planning on June 22, 1993.

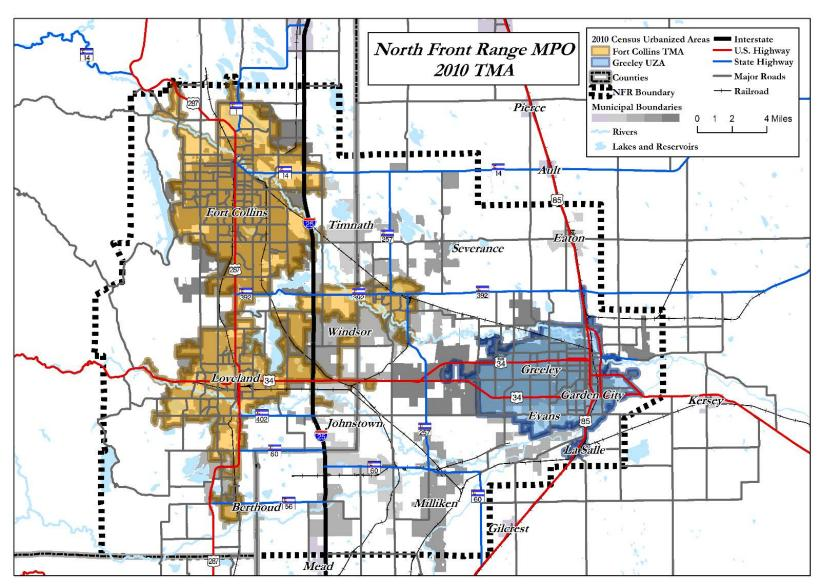
Voting members of the NFRT & AQPC are the municipalities of Berthoud, Eaton, Evans, Fort Collins, Garden City, Greeley, Johnstown, LaSalle, Loveland, Milliken, Severance, Timnath, Windsor, and the counties of Larimer and Weld. The Colorado Transportation Commission and the Colorado Department of Public Health and Environment (CDPHE) Air Pollution Control Division (APCD) are also voting members.

The Federal Highway Administration (FHWA) defines the North Front Range Transportation & Air Quality Planning Council (NFRT & AQPC, dba. NFRMPO) as a Transportation Management Agency (TMA) based on the 2000 Census data. In addition to the TMA, a second urbanized area including the cities of Evans and Greeley and the towns of Garden City and LaSalle is also within the boundaries. The TMA includes Fort Collins, most of Loveland, and portions of Berthoud and Windsor, was created with a population of 206,000. The over-200,000 population threshold resulted in the designation of a Fort Collins Transportation Management Area and the North Front Range TMA. The agency's TMA designation requires completion of additional planning responsibilities, including development of a Congestion Management Process (CMP), and a Certification Review every four years by the FHWA, Federal Transit Administration (FTA), and Colorado Department of Transportation (CDOT), and more transit planning responsibilities in cooperation with the urbanized areas. A map of the NFRMPO boundary and the urbanized areas is provided in Figure 1.

#### **PURPOSE AND PROCESS**

This Unified Planning Work Program (UPWP) provides a transportation planning work program for the NFRT & AQPC for Fiscal Year 2017 (October 1, 2016 – September 30, 2017). This document contains work tasks that assign responsibilities for tasks to the Metropolitan Planning Organization (MPO), its member governments, and to CDOT. The document reflects the Planning Council's goals, the Regional Transportation Plan (RTP), and the 2013 Memorandum of Agreement (MOA) with CDOT.

Figure 1: North Front Range MPO Area



Responsibility for carrying out the Continuing, Comprehensive, and Cooperative (3C) planning process rests jointly with the NFRMPO and CDOT, as described in the 2013 MOA between the two agencies. The "3C" process in the NFRT & AQPC area is designed to provide for centralized administration combined with maximum participation and direction from local governments. The planning relationships are detailed in *Figure 2*.

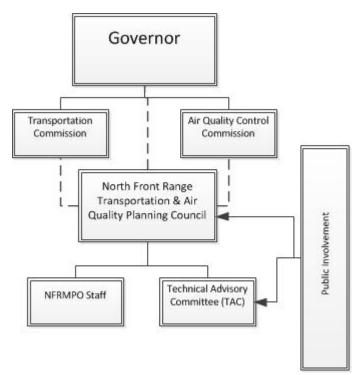


Figure 2: NFRMPO Planning Relationships

Development of the UPWP is guided by Federal and State regulations.

#### **PLANNING ISSUES**

#### FIXING AMERICA'S SURFACE TRANSPORTATION (FAST) ACT

On December 4, 2015 President Obama signed into law the Fixing America's Surface Transportation (FAST) Act (Pub. L. No. 114-94) a five-year long term authorization after 36 short term extensions. The FAST Act authorizes \$305B over fiscal years 2016 through 2020 for highway, highway and motor vehicle safety, public transportation, motor carrier safety, hazardous materials safety, rail, and research, technology, and statistics programs. The FAST Act maintains FHWA's focus on safety, keeps intact the established structure of the various highway-related programs they manage, continues efforts to streamline project delivery, and for the first time, provides a dedicated source of federal dollars for freight projects. With the enactment of the FAST Act, states and local governments are now moving forward with critical transportation projects with the confidence that they will have a federal partner over the long term.

FAST sets the course for the nation's transportation system with changes and reforms to many Federal transportation programs including:

- Organizational changes that will provide an opportunity for important structural improvements with the potential to accelerate the delivery of innovative finance projects
- Improved project delivery using online systems to track projects and interagency coordination processes
- Establishes both formula and discretionary grant programs to fund critical transportation projects which would benefit freight movements
- Reinstating the popular bus discretionary grant program and strengthening the Buy America requirements that promote domestic manufacturing through vehicle and track purchases
- Establishes a new National Surface Transportation and Innovative Finance Bureau within the USDOT to serve as a one-stop shop for state and local governments to receive federal funding, financing, or technical assistance
- Allocates slightly more formula funds to local decision makers and provide planners with additional design flexibilities
- Converts the long-standing Surface Transportation Program into the Surface Transportation *Block Grant* (STBG)Program acknowledging this program has the most flexible eligibilities among all Federal-aid highway programs and aligning the program's name with how FHWA has historically administered it with the following set:
  - Funding for Transportation Alternatives (TA)
  - o Two percent for State Planning and Research (SPR)
  - o Funding for bridges not on Federal-aid highways
- Continues the overarching requirement that Highway Safety Improvement Program (HSIP) funds be used for safety projects which are consistent with the State's Strategic Highway

Safety Plan (SHSP) and which correct or improve a hazardous road location or feature or address a highway safety problem and added the following activities as eligible:

- o Installation of vehicle-to-infrastructure communication equipment.
- o Pedestrian hybrid beacons.
- Roadway improvements that provide separation between pedestrians and motor vehicles, including medians and pedestrian crossing islands.
- Other physical infrastructure projects not specifically enumerated in the list of eligible projects.

#### **U.S. CONGRESSIONAL DISTRICT**

Effective January 1, 2013, the State of Colorado adopted new U.S. Congressional Districts. The NFRMPO region is entirely within two districts along the county line between Larimer and Weld counties. District 2 (Representative Jared Polis) encompasses Larimer County in addition to Boulder County and various mountain communities. District 4 (Representative Ken Buck) covers the entire eastern portion of Colorado to the state border, including all of Weld County. Figure 3 shows the Colorado Congressional Districts.

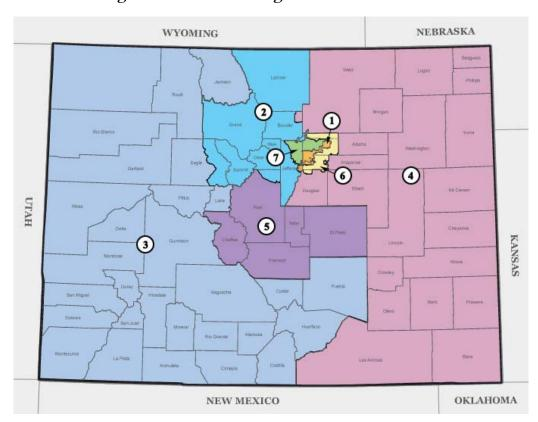


Figure 3: Colorado Congressional Districts

The NFRMPO engages the Congressional offices and invites them to NFRMPO meetings, mailings, and legislative actions.

#### **COLORADO DEPARTMENT OF TRANSPORTATION**

#### STATEWIDE PLANS

CDOT adopted the 2040 Statewide Transportation Plan in March 2015 along with associated updated Statewide Plans:

- Statewide Transit Plan (March 2015)
- Strategic Highway Safety Plan (October 2014)
- Statewide Transportation System Management and Operations Plan
- Colorado State Highway Freight Plan (July 2015)
- Colorado State Freight and Passenger Rail Plan (March 2012)
- Statewide Bicycle and Pedestrian Plan (October 2012)
- Colorado Aviation System Plan Update (2011)
- Colorado's Risk Based Asset Management Plan (December 2013)

The Statewide Transportation Plan incorporates the Colorado Transportation Planning Region's (TPR) plans (including the five MPOs). CDOT regions were updated in 2013 and the NFRMPO is located entirely within Region 4. The five CDOT regions are shown in *Figure 4*.

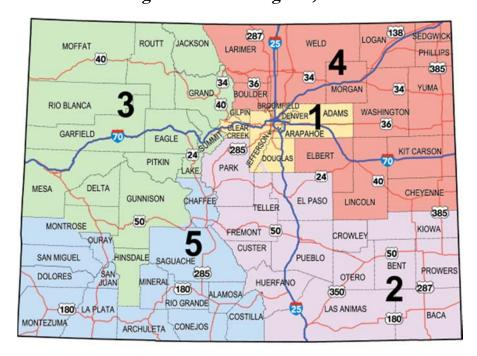


Figure 4: CDOT Regions, 2013

#### IMPLEMENTATION OF THE NORTH I-25 EIS

The North I-25 Environmental Impact Statement (EIS) was completed in October 2008 and the first ROD was awarded in December 2011. The EIS extends from Fort Collins to Denver Union Station and from US 287 to US 85. The preferred alternative includes three phases, with a portion included in the adopted NFRMPO 2040 RTP. The main north/south transit improvements include regional express bus service on North I-25 between Fort Collins and Denver (initiated as Bustang in July 2015), commuter bus on US 85 between Greeley and Denver, and passenger rail service on the US 287 corridor from Fort Collins to Denver.

Phase 1, with implementation by 2035, calls for the construction of managed express lanes on I-25 from Weld County Road (WCR) 38 to SH56 and SH392 to the SH14 interchange. It also includes three interchange upgrades at SH56, SH14, and US 34/Centerra Parkway.

In 2013, CDOT embarked on a one-time cash spend down program, Responsible Acceleration of Maintenance and Partnerships (RAMP), which fast tracked construction projects. CDOT is investing RAMP dollars into two (2) projects on I-25: extending managed lanes from 120th Ave in Denver north, as well as replacing bridges at Crossroads Boulevard in Loveland to meet future roadway profile needs. A criteria for the RAMP program is that project must reach substantial completion by December 2017. Both of these projects are currently on track to meet that deadline. In addition, CDOT continues to invest in pre-construction activities (i.e. design, ROW, acquisition, utility relocations) for the entire I-25 corridor. The local communities in Northern Colorado formed an I-25 Coalition and businesses formed the Fix N-25 Business Alliance. In January 2016, the I-25 Committee established a Funding Subcommittee that meets monthly to identify funding options for the I-25 improvements. In April 2016, the NFRMPO and CDOT submitted FASTLANE and TIGER applications for two bridges, a managed lane from north of SH402 to SH14, and transit ramps. CDOT hopes to attract a concessionaire to construct and operate the entire segment. If the funding is awarded from the FASTLANE or TIGER grants, CDOT may construct the three lane segments sooner than originally anticipated in the EIS. The local communities in Northern Colorado have committed nearly \$25M to match the two grants.

#### **LEAD AIR QUALITY PLANNING AGENCY DESIGNATION**

In 1993, the Governor designated the NFRMPO as the Lead Planning Agency (LPA) for Carbon Monoxide (CO) for the Fort Collins and Greeley nonattainment areas. Both areas are now in compliance and in the second 10-year limited maintenance plan time period.

The NFRMPO is also a part of a larger nonattainment area for ozone. The ozone area covers seven counties in the Denver Metro area and most of Weld and Larimer counties in the North Front Range. In 2013, the Governor designated the Regional Air Quality Council (RAQC) as the Lead Planning Agency for the entire ozone nonattainment as a single LPA for each pollutant is typical. As a result, representatives from the NFRMPO, Larimer County, and Weld County were appointed to serve on the RAQC Board to ensure North Front Range representation during the ozone planning process. In addition, a representative from the RAQC has been appointed to the Technical Advisory Committee (TAC) as a non-voting member. The NFRMPO extends the marketing and outreach for the RAQC to the northern portion of the nonattainment area providing unified education on the OzoneAware Program.

#### **ECONOMIC DEVELOPMENT**

There are two Economic Development agencies in Northern Colorado, Upstate Colorado which covers Weld County and the Northern Colorado Economic Alliance which replaced the Northern Colorado Economic Development Corporation which covers Larimer County. Upstate Colorado is a public/private non-profit. The Northern Colorado Economic Alliance was formed and is funded by businesses exclusively.

The Northern Colorado economy has recovered faster than many other parts of the country. The rental and housing market in Fort Collins, Greeley, and Loveland have vacancy rates under two percent with residents paying as much as 50 percent of their salary for housing. Development is again on the increase for both residential and commercial properties across the region.

The oil and gas industry has been a strong influence in the region, predominately in Weld County where most of the oil wells in the State exist. The increase in oil and gas truck traffic impacts the road operating and maintenance conditions. Additionally, the influx of oil field workers has reduced the vacancy rates, propping up the property values in many Weld County communities. The reduction in gasoline prices has had limited impact on housing availability or affordability although there have been some layoffs in the industry.

#### **VETERANS, SENIORS, AND PEOPLE WITH DISABILITIES**

Veterans across the North Front Range region travel to the Cheyenne, Wyoming and Denver VA hospitals for specialized services. However, medical transportation is not the only transportation issue facing veterans as they navigate health, employment, and aging issues. Veterans reintegrating into society after active duty also face transportation issues for employment and support services access.

Seeking employment and securing jobs often hinges on transportation or the lack thereof. In both Larimer and Weld counties, veterans have a higher unemployment rate than the general population. The availability of transportation within and between the communities is low. Solutions needed include additional funding for transportation as well as outreach and education specific to veterans and their families regarding available options.

The senior population will be the fastest growing age group in the State with the over 65 population projected to increase by 127 percent from 2015 to 2040, compared to the 72 percent increase for the 20-44 population. The NFRMPO region's challenge is the large percentage of seniors' residing outside urban areas, where few if any transportation alternatives to a personal vehicle exist. Establishing a rural transit network which combines public, private, and non-profit resources and connects to urban services is needed to fill the gap that currently exists.

The percentage of people with disabilities in the region as identified in the 2014 American Community Survey ranges from 7.4 percent in Fort Collins to almost 12 percent in Greeley. In Larimer County 9.4 percent self-identify as having a disability compared to 10.5 percent in Weld County. Transportation for individuals with disabilities, particularly those who live in the rural portions of the region, are extremely limited. Individuals who use wheelchairs are especially constrained as para-transit services or private taxi (Yellow Cab) are the only public options available. Para-transit is only available with limited service hours in the urban areas. Cab service covers a wider geographic area and expanded time-frame, but is cost prohibitive for all but a few individuals.

Working to bridge the gap between urban services that fall within a certain area in the four primary regional communities and the large rural area which offers more affordable housing is key to increasing service levels for veterans, seniors, and people with disabilities. It is also critical to ensure that affordable housing is connected to services and jobs with transportation choices. The other option is to realistically consider the cost of housing and transportation together when selecting an affordable living situation.

#### **CHANGING DEMOGRAPHICS**

#### AGE DISTRIBUTION - LARIMER AND WELD COUNTIES

The demographics of Weld and Larimer counties are projected to diverge based on the age and family makeup of the population. Weld County has available land for development and is more oriented to young families. This may actually push the median age in Weld County lower in the future.

Larimer County, by contrast, is expected to grow most significantly in the over 60 age bracket despite the presence of Colorado State University (CSU). This is consistent with the majority of the State.

Larimer County has less available land for development due to the high proportion of State and Federal lands in the County. However, the North Front Range as a whole is still expected to have a strong growth rate which will almost double the population by 2040.

#### A NEW DIRECTION

A study released in spring of 2013 (<u>A New Direction</u>, <u>Our Changing Relationship with Driving and the Implications for America's Future</u>), provides data on the shift in driving demand. The report clearly states that for the Baby Boom generation, driving demand is not the same as for future generations, particularly Millennials (those born between 1983 and 2000) which is now the largest generation in the US.

"Americans drive fewer total miles today than we did eight years ago, and fewer per person than we did at the end of Bill Clinton's first term. The unique combination of conditions that fueled the Driving Boom—from cheap gas prices to the rapid expansion of the workforce during the Baby Boom generation—no longer exists. Meanwhile, a new generation—the Millennials—is demanding a new American Dream less dependent on driving."

There is no way to know for certain what will happen in the future. This change in driving demand could have a significant impact on transportation demand and transportation funding as it is currently structured. The advent of driverless vehicles that may or may not be personally owned could impact both the number of trips and the autonomy of the aging population. It also may significantly impact the amount of land available for development as there will be less need for parking storage, particularly near downtowns and commercial centers.

#### TRANSPORTATION FUNDING

Funding for transportation has been declining for decades. Congress has not increased transportation user fees since 1993 and with the increased fuel efficiency, alternative fuels, and people driving less, funding levels have not kept pace with transportation needs. Colorado last raised the State gas tax in 1991. Instead of an increase in formula funds, the federal government has issued calls for projects through grant applications like Transportation Investment Generating Economic Recovery (TIGER) or provided one-time stimulus funding like the American Recovery and Reinvestment Act of 2009 (ARRA). Neither of these funding sources is ideal for comprehensive implementation of the region's needs. The transportation issues are being pushed down to the local level as Federal and State funding is less available. In a growing state like Colorado, the federal formulas are also not providing the funding needed because formulas are only updated when additional funding is added to the "pot."

Organizations within Colorado are starting to look at a sales tax to raise funds for transportation needs. Although MPACT 64 chose not to float a ballot initiative in the fall of 2014, they are still exploring options for funding. During the 2015 legislative session, TRANS Bonds II was proposed, but not moved forward even though it would have raised \$2.5B for new construction if approved by a vote of the people. The need to ensure CDOT has adequate funding for maintenance, limited support for the 2015 proposal. In 2016, TRANS Bonds II was again proposed; however, this time it was paired with a dedicated funding source for maintenance. In addition to the TRANS Bonds II proposal, the Colorado Contractor's Association (CCA) also proposed a sales tax increase.

# RESPONSIBLE ACCELERATION OF MAINTENANCE AND PARTNERSHIPS (RAMP)

In 2013, CDOT crafted a one-time cash spend down program called RAMP. The concept accelerated some projects in the near-term instead of accumulating funding for many projects over time until the projects are fully funded. RAMP has three distinct components:

- Accelerating projects in the Transportation Improvement Program (TIP) and State Transportation Improvement Program (STIP)
- \$175M allocated by CDOT for maintenance work and operational improvements.
- \$125M was identified for public/public partnerships or public/private partnerships (P3)

While RAMP projects were delayed somewhat by the September 2013 flooding, all projects are expected to be completed by 2017. In the NFRMPO area, the Crossroads Bridges will be replaced and widened beginning in 2016.

# FUNDING ADVANCEMENT FOR SURFACE TRANSPORTATION AND ECONOMIC RECOVERY (FASTER)

Governor Ritter signed SB 09-108 into law on March 2, 2009. This law imposes an annual vehicle weight-based fee at the time of vehicle registration. This law funds the following categories which are most relevant to the NFRMPO:

- **FASTER Safety** These funds are the most flexible being used for safety projects. Projects must address a demonstrated safety problem. All projects must be submitted to CDOT for a state call. There is no longer an allocation to Region 4.
- FASTER Transit Regional Pool There is \$15M statewide for transit projects administered by CDOT's Division of Transit and Rail (DTR). The Colorado Transportation Commission assigned all transit grant authority to DTR. Recently the Transportation Commission has allowed DTR to use FASTER funds for transit operations. A total of \$3M

was targeted annually to launch and operate Bustang, the regional transit service between Fort Collins and Denver, Colorado Springs and Denver, and Glenwood Springs and Denver. The launch was very successful, with patrons already providing feedback on expanding the service to nights and weekends.

• **FASTER Bridge** – These funds are controlled by the Colorado Bridge Enterprise (CBE) and are solely for the design and construction of Colorado's poorly rated structures. There is approximately \$115M annually statewide, with projects selected based on structure ratings. The majority of the poorly rated bridges, identified in 2009, have already been reconstructed with only the Central 70 Bridge remaining.

#### GREATER OUTDOOR COLORADO FUNDS (GOCO)

Great Outdoors Colorado (GOCO) awards money to build trails, help open recreation facilities, preserve ranchlands and view corridors, improve and expand river quality and access, and conserve wildlife habitat. The Colorado Lottery is GOCO's only funding source.

The Non-Profit GOCO Board administers the application process for GOCO funds and Northern Colorado has received funds for the Cache la Poudre River Trail. It is one of the primary funding sources identified in adopted 2013 Regional Bike Plan.

#### **FY 2015-2016 ACTIVITIES**

#### **PLANNING ACTIVITIES**

In addition to ongoing planning work tasks, special planning activities undertaken included:

#### REGIONAL TRANSIT ELEMENT (RTE) PLAN

The NFRMPO initiated the 2040 RTE in 2013. For this RTE, staff took steps to create a more robust public involvement process. This led to a more comprehensive look at the regional transit system. Staff also coordinated with the local transit agencies to incorporate their knowledge and expertise into the document and recommendations. Through this process, the NFRMPO created a plan which reflects the needs and values of the communities based on their input. The 2040 RTE was adopted in August 2015.

#### REGIONAL TRANSPORTATION PLAN (RTP)

The NFRMPO initiated the 2040 RTP in late 2014. For this RTP, staff took steps to create a more robust public involvement process, in conjunction with the 2040 RTE, 2015 CMP, and 2015 PIP. This led to a more comprehensive look at the regional transportation system. Staff also coordinated with the local communities to incorporate their knowledge and created a plan which reflects the needs and values of the communities based on their input. The 2040 RTP was adopted in September 2015.

#### **ONLINE TRANSIT GUIDE**

The NFRMPO Mobility Program worked with the Denver region to develop an online transit guide for seniors and disabled riders. The NFRMPO Online Transit Guide is available at noco.findmyride.info. The online guide provides information with direct links for transit services and connections within the NFRMPO region and destinations to the south, including Longmont and Denver.

#### NFRMPO RIDER'S GUIDE

The Rider's Guide was updated in 2016 to include new contact information, changes to providers and types of services available, and a new format. The new format categorizes the information to make the guide more user-friendly. Staff has distributed 500 copies of the Rider's Guide in the NFRMPO area since its release in April 2016.

#### CONGESTION MANAGEMENT PROCESS (CMP)

In late 2014, NFRMPO staff initiated an update of the Congestion Management Process (CMP). A decision was made to move from travel time runs on the Tier One Corridors to Bluetooth data collection using equipment installed in 2015 and 2016, as well as INRIX data purchased by CDOT and available to the NFRMPO, for annual reporting on the Regionally Significant Corridors (RSC).

The 2015 CMP update was adopted in September 2015. The first annual CMP report was issued in late spring 2016.

#### PUBLIC INVOLVEMENT PLAN (PIP)

The NFRMPO initiated the 2015 PIP update in late 2014. Staff worked to develop a more comprehensive PIP for the NFRMPO by developing the document in conjunction with the 2040 RTE, 2015 CMP, and 2040 RTP. The PIP sets out techniques for NFRMPO staff to include a diverse group of residents, stakeholders, and government officials in the planning process. The 2015 PIP was adopted in November 2015.

#### TRANSPORTATION IMPROVEMENT PLAN (TIP) DATABASE

The NFRMPO worked with the consulting firm DTS to implement TIP database, which was completed in 2014. The NFRMPO will continue to improve the TIP database's functionality over the next year as part of the DTS maintenance contract. During 2014, staff implemented the full conversion to the TIP database. There are still improvements to be implemented that will provide functionality to local communities and CDOT for access to the database. The NFRMPO is investigating the use of FHWA's Transportation, Economic, and Land Use System (TELUS) as an alternative.

#### FEDERAL AID PROGRAMS

The NFRMPO completed a four year (2016-2019) Call for Projects during 2014 and allocated \$13.8M in CMAQ funding, \$13.8M in STP Funding, and \$1M in TAP funding for FY2016-2019. NFRMPO will use the same Call for Projects process for the FY2020 and 2021 project selection.

#### PROMOTE TDM ACTIVITIES

Outreach activities in FY2015 and 2016 included:

| Activity  | FY 2015 | FY 2016 (to-date) |
|---|---------|-------------------|
| Leads pursued                                     | 153     | 162               |
| Carpool/Rideshare "SmartTrips" Accounts Activated | 761     | 222               |
| "In-Region" Businesses Contacted                  | 168     | 91                |
| "Out-Region" Businesses Contacted                 | 171     | 69                |
| Area TMA Meetings held                            | 52      | 23                |
| Vanpool formation meetings held                   | 15      | 3                 |
| Events and Transportation Fairs attended          | 16      | 30                |

#### STATE OF COLORADO FASTER GRANT AWARDS

During 2015, the NFRMPO did not purchase any vans. The NFRMPO is planning to use FASTER funds to purchase 10 additional vans in 2016.

#### VANGOTM VEHICLE REPLACEMENTS

During 2015, VanGo<sup>TM</sup> issued one RFP, but did not order any vans. During 2016, VanGo<sup>TM</sup> will issue two RFP's to order and take delivery of 10 vans.

#### VANGOTM FARE PRICING

An analysis of fare revenue, operating costs, funding sources, and program growth was completed in October 2014 and will occur again in October 2016. VanGo<sup>TM</sup> fares increased one percent, effective January 1, 2015. The direct costs (fuel, maintenance, fleet lease payments, and staff salaries) are anticipated to be recouped from rider fares.

#### FRONT RANGE VANPOOL RIDER SURVEY

In fall 2015, the NFRMPO conducted the 9<sup>th</sup> annual Rider Satisfaction Survey in conjunction with DRCOG (RideArrangers), Colorado Springs (Metro Rides), and Boise, Idaho (Commute Ride). A total of 241 VanGo<sup>TM</sup> riders completed the survey (60 percent response rate). The results indicated overall positive customer satisfaction for all facets of the vanpool program. The same providers will repeat the survey in October 2016.

#### ANNUAL VANPOOL SAFETY MEETINGS

The NFRMPO conducted three safety meetings (13th Annual) during the month of September 2015. Meetings were held in Greeley and Fort Collins for vanpoolers to attend on their way home from work. Approximately 20 percent of the VanGo<sup>TM</sup> ridership attended these popular meetings. During the 2015 meeting, VanGo<sup>TM</sup> simulated three different incidents to remind attendees what to do in the event of each type of incident while commuting. The NFRMPO has secured dates and locations for three VanGo<sup>TM</sup> Safety Meetings (14th Annual) in September 2016. One meeting will be conducted in Greeley and two will be held in Fort Collins.

#### MONITOR VANPOOL EMERGENCY CONTINGENT PLAN

NFRMPO staff continues to meet two to three times a year with Front Range Vanpool Services, which consists of VanGo<sup>TM</sup> (servicing Northern Colorado), Metro Rides<sup>TM</sup> (servicing the Colorado Springs area) and V-Ride<sup>TM</sup> (servicing Metro Denver). NFRMPO staff provides an annual emergency preparedness drill for the VanGo<sup>TM</sup> program. NFRMPO staff updates and maintains the System Security and Emergency Preparedness Plan manual on an annual basis.

#### **IMPLEMENTATION ACTIVITIES**

The City of Fort Collins extended their FLEX service to Boulder in January 2016. The project used CMAQ funds from the Denver Regional Council of Governments (DRCOG) to extend service from Longmont to Boulder. The service is averaging 186 riders daily from Fort Collins to Boulder.

GET completed and implemented a route redesign for their entire fixed-route system in January 2016. GET has also initiated a Strategic Planning Effort.

The NFRMPO continued to work with CDOT to streamline the TIP development and amendment process. The NFRMPO completed full amendments quarterly, administrative modifications monthly and CDOT will amend the STIP appropriately.

A Planning and Environmental Linkages study continued on US 85 from the Town of Nunn to I-76 to develop a strategic vision for the corridor. The vision for the corridor identifying safety and operational needs along US 85 determining short-term and long-term transportation priorities was completed. Public Meetings were held along the corridor in late March and early April 2016.

CDOT has initiated design for the I-25/Crossroads Interchange, which will begin construction in summer 2016, and the southbound I-25 Truck Climbing Lane south of Berthoud and the SH56 exit, which will begin construction in spring 2016. The Crossroads Interchange project will use RAMP and STP Metro funding. The Truck Climbing Lane project will use regional priority project funding as well as STP Metro dollars.

The Northern Colorado Bicycle and Pedestrian Collaborative was instrumental in the NFRMPO Call for Projects in 2014 by recommending two regional trails to receive Transportation Alternatives Program (TAP) funding. The collaborative will assist in this capacity again in the 2016 Call for Projects. The collaborative held a conference in November 2015 with a focus on regional health and economic vitality and will host another conference in November 2017.

CDOT installed a permanent bicycle and pedestrian counter along the Mason Trail in Fort Collins in April 2015 and have seen an average of 1,203 bicyclists and pedestrians per day. In September 2015, NFRMPO purchased five bicycle and pedestrian counters (two permanent and three mobile). The two permanent counters were installed in April 2016 at two locations along the Poudre River Trail, one in Larimer County and one in Weld County.

The Mobility Committees completed and updated print version of a transit Rider's Guide. Since 2009, the Mobility Management program has provided monthly reimbursement funding for the Senior Resource Services Volunteer Driver Program which had 200 drivers in 2016 providing service to 800 seniors in Weld County.

## UNIFIED PLANNING ACTIVITIES

## **SUMMARY**

The Unified Planning Work Program (UPWP) has been prepared to provide details of the NFRMPO planning process, work scheduled for the October 1 to September 30 fiscal year, and proposed expenditures by work element. The UPWP seeks to reflect NFRMPO Council and Technical Advisory Committee (TAC) goals, roles, responsibilities, and available resources. The UPWP will undergo reevaluation at mid-year and amendments will be made if necessary.

The NFRMPO UPWP presents work tasks in six elements that group the types of activities needed to maintain, update, report, implement, administer, and operate the NFRMPO transportation planning process. The six major elements and their general content are as follows:

- 1. Plan Monitoring: These activities are concerned with the regular collection, maintenance, and analysis of area wide planning related data. Using established data files and accepted data collection procedures, land use, transportation, employment, demographic and environmental indicators NFRMPO monitors their influence on the area wide transportation planning process. NFRMPO structures the monitoring work tasks to facilitate their use in the development and periodic reappraisal of comprehensive plan elements and plan implementation activities. NFRMPO coordinates the tasks to avoid duplication of the monitoring efforts of local agencies.
- **2. Plan Development and Detailing:** Consistent with policy directives and monitoring activities, NFRMPO details and revises sub-elements of the NFRMPO RTP when deemed necessary by federal requirements or Council. Updated activities may focus on a specific geographic area, such as a particular transportation corridor, or may center on a specific aspect of the RTP such as public transit, non-motorized facilities or land use.
- **3. Special Planning Services:** NFRMPO intends these work tasks to ensure the broad understanding and consistent use of the planning program's findings by those responsible for public and private plan implementation activities. This section includes such tasks as governmental and private liaison, the publication and distribution of transportation planning related materials, participation in special projects or studies, and representation on regional and local committees under Council direction.
- **4. Plan Implementation:** Incorporating the NFRMPO's responsibilities into plan implementation activities is the principal focus of this element. Included are such tasks as: reviews and recommendations pertaining to short and long range implementation programs for the area's major transportation systems, development of a TIP, and allocations and management of federal funds.

- **5. Program Administration:** The purpose of this element is to develop and administer, within the requirements of the UPWP, responsible program, grants, and contract management activities.
- **6. Operations:** The VanGo<sup>TM</sup> Vanpool services are part of the NFRMPO programs that work to reduce congestion and emissions. They are not included in the NFRMPO Budget, rather it is presented separately since they are an Enterprise Fund and must be kept separate for auditing purposes. This element includes all aspects of the VanGo<sup>TM</sup> program from vehicle acquisitions and maintenance to billing and reporting of trips taken.

Following the Budget Summaries, the individual work tasks for FY2017 are detailed. The objectives of each task are included, with a description of the method used to conduct the task, the overall impact of the task, and the proposed products. Additionally, work tasks provide the estimated person weeks needed for staff and the estimated budget and NFRMPO funding distribution.

Table 1: NFRMPO 2017 Budget

|  | FHWA<br>STP Metro | Match<br>STP Metro | FHWA/FTA<br>CPG | Match<br>CPG | FTA<br>5310 | FTA 5310<br>Match | CDPHE    | TOTAL     |
|--|-------------------|--------------------|-----------------|--------------|-------------|-------------------|----------|-----------|
| PLAN MONITORING  |                   |                    |                 |              |             |                   |          |           |
| 1.1 Data Collection and Analysis                                 | 0                 | 0                  | 81,854          | 17,016       | 0           | 0                 | 0        | \$98,870  |
| 1.2 Safety and Security  | 0                 | 0                  | 4,368           | 908          | 0           | 0                 | 0        | \$5,276   |
| 1.3 Local Plan Reviews   | 0                 | 0                  | 4,368           | 908          | 0           | 0                 | 0        | \$5,276   |
| 1.4 Congestion Management Annual Report                          | 60,877            | 12,655             | 0               | 0            | 0           | 0                 | 0        | \$73,532  |
| PLAN MONITORING SUBTOTAL   | \$60,877          | \$12,655           | \$90,590        | \$18,832     | \$0         | \$0               | \$0      | \$182,954 |
| PLAN DEVELOPMENT   |                   |                    |                 |              |             |                   |          |           |
| 2.1 Regional Transportation Plan Management                      | 0                 | 0                  | 17,474          | 3,632        | 0           | 0                 | 0        | \$21,106  |
| 2.2 Non-Motorized Plan   | 0                 | 0                  | 35,661          | 7,413        | 0           | 0                 | 0        | \$43,074  |
| 2.3 Transportation and Land Use Model Management                 | 0                 | 0                  | 53,613          | 11,144       | 0           | 0                 | 5,000    | \$69,757  |
| 2.4 Local Transportation Plan                                    | 0                 | 0                  | 19,614          | 4,077        | 0           | 0                 | 0        | \$23,691  |
| 2.5 Freight Plan   | 99,865            | 22,145             | 0               | 0            | 0           | 0                 | 0        | \$122,010 |
| 2.6 Planning Council and Technical Advisory<br>Committee Support | 0                 | 0                  | 63,620          | 13,226       | 0           | 0                 | 0        | \$76,846  |
| 2.7 UPWP Development and Amendments                              |                   |                    | 22,878          | 4,756        | 0           | 0                 | 0        | \$27,634  |
| PLAN DEVELOPMENT SUBTOTAL  | \$99,865          | \$22,145           | \$212,860       | \$44,248     | \$0         | \$0               | \$5,000  | \$384,118 |
| PLANNING SERVICES  |                   |                    |                 |              |             |                   |          |           |
| 3.1 Special Participation  | 0                 | 0                  | 52,702          | 10,955       | 0           | 0                 | 5,000    | \$68,657  |
| 3.2 Electronic Communications                                    | 0                 | 0                  | 109,259         | 22,713       | 0           | 0                 | 15,000   | \$146,972 |
| PLANNING SERVICES SUBTOTAL                                       | \$0               | \$0                | \$161,961       | \$33,668     | \$0         | \$0               | \$20,000 | \$215,629 |

Table 1: NFRMPO 2017 Budget- Continued

|  | FHWA STP<br>Metro | Match<br>STP | FHWA/FTA<br>CPG | Match<br>CPG | FTA<br>5310 | FTA 5310<br>Match | СДРНЕ | TOTAL     |
|--|-------------------|--------------|-----------------|--------------|-------------|-------------------|-------|-----------|
| PLAN IMPLEMENTATION                    |                   |              |                 |              |             |                   |       |           |
| 4.1 Project Assistance                 | 0                 | 0            | 21,842          | 4,541        | 0           | 0                 | 0     | \$26,383  |
| 4.2 Transportation Improvement Program | 62,823            | 13,059       | 0               | 0            | 0           | 0                 | 0     | \$75,882  |
| 4.3 Federal Funds Management           | 26,396            | 5,487        | 0               | 0            | 0           | 0                 | 0     | \$31,883  |
| 4.4 Mobility Management                | 0                 | 0            | 0               | 0            | 51,763      | 22,555            | 0     | \$74,318  |
| PLAN IMPLEMENTATION SUBTOTAL           | \$89,219          | \$18,546     | \$21,842        | \$4,541      | \$51,763    | \$22,555          | \$0   | \$208,466 |

| PROGRAM ADMINISTRATION                      |           |          |           |           |          |          |          |             |
|---|-----------|----------|-----------|-----------|----------|----------|----------|-------------|
| 5.0 TAC Support and Construction–Local only | 0         | 0        | 0         | 14,000    | 0        | 0        | 0        | \$14,000    |
| 5.1 Program Management                      | 0         | 0        | 152,897   | 31,784    | 0        | 0        | 0        | \$184,681   |
| 5.2 Grant Reporting and Management          | 0         | 0        | 12,577    | 2,614     | 0        | 0        | 0        | \$15,191    |
| 5.3 Human Resources                         | 0         | 0        | 60,630    | 12,604    | 0        | 0        | 0        | \$73,234    |
| PROGRAM ADMINISTRATION SUBTOTAL             | \$0       | \$0      | \$226,104 | \$61,002  | \$0      | \$0      | \$0      | \$287,106   |
|   |           |          |           |           |          |          |          |             |
| NFRMPO TOTALS                               | \$249,961 | \$53,346 | \$713,357 | \$162,291 | \$51,763 | \$22,555 | \$25,000 | \$1,278,273 |

Table 2: VANGO<sup>TM</sup> 2017 Budget

|                         | FTA Van Sales | Local<br>Van Sales | FC Sales<br>Tax | FASTER    | VanGo™<br>Fares | VanGo <sup>TM</sup><br>Reserves | Total       |
|-------------------------|---------------|--------------------|-----------------|-----------|-----------------|---------------------------------|-------------|
| OPERATIONS              |               |                    |                 |           |                 |                                 |             |
| 6.1 Vanpool Services    | 85,000        | 0                  | 897             | 0         | 831,789         | 88,056                          | \$1,005,742 |
| 6.2 Vanpool Marketing   | 0             | 0                  | 190,474         | 0         | 0               | 37,406                          | \$227,880   |
| 6.3 Vehicle Acquisition | 0             | 0                  | 176,033         | 240,000   | 0               | 0                               | \$416,033   |
| 6.4 Grant Management    | 0             | 0                  | 6,597           | 0         | 9,189           | 0                               | \$15,786    |
| 6.5 Grant Reporting     | 0             | 0                  | 44,758          | 0         | 0               | 0                               | \$44,758    |
| OPERATIONS SUBTOTAL     | \$85,000      | \$ 0               | \$418,759       | \$240,000 | \$840,978       | \$125,462                       | \$1,710,199 |

THIS PAGE INTENTIONALLY BLANK

# I. MONITORING

### 1.1 DATA COLLECTION AND ANALYSIS

## **OBJECTIVE**

This task maintains and expands current data files on the NFRMPO transportation system and demographic characteristics. The NFRMPO analyzes short-range planning efforts and evaluates the Long-Range Transportation Plan objectives, assumptions, and recommendations using these databases.

### **METHOD**

In cooperation with local communities, transportation agencies, and planning staffs, the NFRMPO regularly obtains updated information on demographics, land use, and all aspects of the transportation system. Examples include population, dwelling units, employment, Master Plans, and Zoning Plans. The highway data collected includes changes in road miles, road characteristics, as well as automobile, truck, bike, and pedestrian traffic counts. The NFRMPO also collects transit data, including service hours, frequencies, routes, fixed-route stop locations, ridership, vehicles, and expenditures from the appropriate public and private agencies.

The NFRMPO monitors and analyzes travel characteristics at established screen lines to determine trip volumes, modal splits, and vehicle occupancy. Wherever possible, NFRMPO will compare the data collected against information previously collected and the NFRMPO long-range plan projections. The data collected for this work task will be incorporated into the long-range plan, the non-motorized plan, transit plan, and other project-specific reports. These reports will provide a more focused perspective of transportation issues at the local level.

### OVERALL IMPACT/INTENT

This task provides a historical basis for comparative analysis of the transportation system with previous years, and identifies needed adjustments to the Long-Range Transportation Plan projects and the selection of projects for federal funding. This task also provides some of the necessary inputs to the NFRMPO Regional Travel Demand Model.

## 2017 PRODUCTS

- 1. Expanded and updated data files
- 2. Vehicle travel time collector and bicycle and pedestrian counter data
- 3. Summary of transportation data and analysis in the Transportation Profile
- 4. Summary of On the Move Quarterly Newsletter articles
- 5. Staff memos and working papers
- 6. CDOT Online Traffic Counts Listing

## FY 2017

## PERSON/WEEKS: 24

## **2017 BUDGET:**

| Personnel    | \$55,200     |
|--------------|--------------|
| Other Direct | 35,550       |
| Indirect     | <u>8,119</u> |
| Total        | \$98,869     |

## **DISTRIBUTION**:

| Federal            |               |
|--------------------|---------------|
| CPG (82.79%)       | \$81,854      |
| CPG match (17.21%) | <u>17,015</u> |
| Total              | \$98,869      |

| Out of State Travel | 0             |
|---------------------|---------------|
| Consultant          | 0             |
| Other               | <u>35,550</u> |
| Total               | \$35,550      |

### 1.2 SAFETY AND SECURITY

## **OBJECTIVES**

This work task collaborates with CDOT in the development of the Colorado Integrated Safety Plan. The Plan is performance based and documents how well the State is performing in roadway traffic safety, safety education, and enforcement.

### **METHOD**

CDOT is the lead agency in the development, implementation, and monitoring of this plan. The NFRMPO collaborates in supplying data and analysis as needed. NFRMPO staff also participates with the I-25 Traffic Incident Management Plan (TIMP) coalition to address incidents.

## OVERALL IMPACT AND /INTENT

The mission of the CDOT Safety and Traffic Engineering Branch and the Office of Transportation Safety is to reduce the incidence and severity of motor vehicle crashes and the human and economic losses associated with them.

### **2017 PRODUCTS**

- 1. Meeting attendance/coordination
- 2. Data files
- 3. Construction location maps

### FY 2017

2

PERSON/WEEKS:

### **2017 BUDGET:**

| Personnel    | \$4,600 |
|--------------|---------|
| Other Direct | 0       |
| Indirect     | 677     |
| Total        | \$5,277 |

## 2017 DISTRIBUTION

| Federal              |         |
|----------------------|---------|
| CPG (82.79%)         | \$4,368 |
| Local match (17.21%) | 909     |
| Total                | \$5,277 |

| Out of State Travel | 0        |
|---------------------|----------|
| Consultant          | 0        |
| Other               | <u>0</u> |
| Total               | \$ 0     |

### **1.3 LOCAL PLAN REVIEWS**

## **OBJECTIVE**

This work task provides NFRMPO staff time to review local government development proposals against transportation and comprehensive/Master plans within the NFRMPO. The objective is to provide input from a regional perspective for local government consideration during the plan development process.

### **METHOD**

The NFRMPO staff will work with the local governments during the review process and comment on transportation and comprehensive/Master plans particularly as it relates to the Regional Bike Plan implementation/Non-motorized Plan implementation.

## OVERALL IMPACT/INTENT

This work task improves the local planning coordination through early and comprehensive reviews by the transportation planning and implementing agencies. This task links land use development and the transportation impacts associated with the land use decisions.

### 2017 PRODUCTS

- 1. Copies of Plans reviewed
- 2. List of Plans reviewed
- 3. Transportation and Land Use comments, as requested

## FY 2017

PERSON/WEEKS: 2

## **2017 BUDGET:**

| Personnel    | \$4,600 |
|--------------|---------|
| Other Direct | 0       |
| Indirect     | 677     |
| Total        | \$5,277 |

## 2017 DISTRIBUTION

| Federal              |         |
|----------------------|---------|
| CPG (82.79%)         | \$4,368 |
| Local match (17.21%) | 909     |
| Total                | \$5,277 |

| Out of State Travel | 0        |
|---------------------|----------|
| Consultant          | 0        |
| Other               | <u>0</u> |
| Total               | \$ 0     |

## 1.4 CONGESTION MANAGEMENT PROCESS (CMP) ANNUAL REPORT

## **OBJECTIVE**

Federal requirements state that regions with more than 200,000 people, known as Transportation Management Areas (TMAs), must maintain a Congestion Management Process (CMP) or a Congestion Management Plan and use it to make informed transportation planning decisions. The Federal Highway Administration (FHWA) defines a CMP as a "systematic transparent process for managing congestion that provides information on transportation system performance and on alternative strategies for alleviating congestion and enhancing mobility." The CMP task defines congested corridors in the region, develops strategies to mitigate the congestion, and monitors the effectiveness of the strategies. In line with the FAST Act, the Congestion Management assessment will use the performance measures identified as part of the CMP and RTP.

### **METHOD**

The NFRMPO collects data on congested Regionally Significant Corridors (RSC) as defined in the 2040 RTP and 2015 Congestion Management Process as well as region-wide when necessary. The NFRMPO obtains data regularly from CDOT, the North Front Range cities and counties, and transit providers in the region. NFRMPO will collect travel time information on the defined congested corridors.

### OVERALL IMPACT AND /INTENT

This report documents system-wide performance measures related to congestion. The NFRMPO Council adopted the region's updated CMP in September 2015. The CMP strongly emphasizes data collection to measure and monitor the transportation system's performance and provide a mechanism to inform transportation investment decisions.

- 1. Data Collection and analysis
- 2. An annual report presenting current and historical data
- 3. An 11x17 brochure summarizing the report findings for distribution to the public
- 4. Process to update the RSCs for the 2045 RTP

# PERSON/WEEKS: 8

# <u>2017 BUDGET</u>:

| Personnel    | \$18,400     |
|--------------|--------------|
| Other Direct | 52,425       |
| Indirect     | <u>2,706</u> |
| Total        | \$73,531     |

# <u>2017 DISTRIBUTION</u>:

| Federal            |       |               |
|--------------------|-------|---------------|
| STP (82.79%)       |       | \$60,877      |
| STP match (17.21%) |       | <u>12,654</u> |
|                    | Total | \$73,531      |

| Out of State Travel | 0             |
|---------------------|---------------|
| Consultant          | 0             |
| Other               | <u>52,425</u> |
| Total               | \$52,425      |

## II. PLAN DEVELOPMENT

## 2.1 REGIONAL TRANSPORTATION PLAN (RTP) MANAGEMENT

## **OBJECTIVE**

This Work Task allows for the monitoring and amendment of the NFRMPO 2040 RTP and aligning it with the FAST Act. The 2040 RTP incorporated performance measures as part of each component including RTE, CMP, 2013 Regional Bicycle Plan, and project selection through the 2014 Call for Projects.

### **METHOD**

The NFRMPO Council adopted the 2040 RTP in September 2015. This work tasks involves the call for RTP amendments at least annually. This task also completes the Environmental Justice (EJ) and Environmental Mitigation analysis on every amendment.

## OVERALL IMPACT/INTENT

This Work Task monitors and amends the 2040 RTP to meet all of the federal and state requirements as needed. A long-range, financially-constrained transportation plan allows projects to move into the TIP and sets the funding priorities for the region.

## 2017 PRODUCTS

- 1. 2040 RTP Amendments as needed
- 2. Air Quality Conformity as needed

FY 2017

PERSON/WEEKS: 8

# <u>2017 BUDGET</u>:

| Personnel    | \$18,400 |
|--------------|----------|
| Other Direct | 0        |
| Indirect     | 2,706    |
| Total        | \$21,106 |

# 2017 DISTRIBUTION

| Federal              |          |
|----------------------|----------|
| CPG (82.79%)         | \$17,474 |
| Local match (17.21%) | 3,632    |
| Total                | \$21,106 |

| Out of State Travel | 0        |
|---------------------|----------|
| Consultant          | 0        |
| Other               | <u>0</u> |
| Total               | \$ 0     |

### 2.2 NON-MOTORIZED PLAN

## **OBJECTIVE**

This Work Task allows for the development a NFRMPO Non-Motorized Plan (NMP). The NMP builds upon the 2013 NFRMPO Regional Bicycle Plan by incorporating pedestrian systems and off-road trails. The NMP will update completed sections of 12 regional bicycle corridors presented in the 2013 bicycle plan and the 2040 RTP, and will add recommendations on developing and monitoring bicycle and pedestrian infrastructure, plans, and programs across the region. Health, accessibility, system equity, and environmental aspects will also be incorporated into the plan. Future RTPs will incorporate non-motorized performance measures.

### **METHOD**

NFRMPO staff will convene a NMP Steering Committee to advise staff on needed content, data sources, public outreach opportunities, and to disseminate the final NMP document. Staff will also coordinate with local communities and outreach groups.

## OVERALL IMPACT/INTENT

This Work Task updates and expands the 2013 Regional Bike Plan to include pedestrian facilities and off-road trails.

- 1. NMP outreach efforts including a survey
- 2. NMP Document on NFRMPO webpage
- 3. NMP Public Brochure
- 4. NMP Steering Committee minutes

# FY 2017

PERSON/WEEKS: 15

# <u>2017 BUDGET</u>:

| Personnel    | \$34,500     |
|--------------|--------------|
| Other Direct | 3,500        |
| Indirect     | <u>5,074</u> |
| Total        | \$43,074     |

# 2017 DISTRIBUTION

| Federal              |              |
|----------------------|--------------|
| CPG (82.79%)         | \$35,661     |
| Local match (17.21%) | <u>7,413</u> |
| Total                | \$43,074     |

| Out of State Travel | 3,500   |
|---------------------|---------|
| Consultant          | 0       |
| Other               | 0       |
| Total               | \$3,500 |

### 2.3 LAND USE & TRANSPORTATION MODELS MANAGEMENT

# **OBJECTIVE**

This Work Task manages the land use allocation and regional travel demand models for the NFRMPO region and the adjacent air quality area and completes the required modeling for air quality conformity.

### **METHOD**

This Work Task develops or updates the land use allocation and the travel demand models together for efficiency and coordination. The land use model uses the control totals for households, population, and employment developed in the forecast work and distributes that information geographically by traffic analysis zone (TAZ) across the region.

The travel demand model uses the land use model output, network, and operational data to assign traffic to the roadway network. There is also a transit network for assigning trips to the transit systems. The models provide information used for the development of the RTP and conformity determinations on the RTP and TIP. The NFRMPO makes the travel model available to local member governments for their own use.

NFRMPO staffs provide data and analysis, such as network and traffic counts, and are competent to run applications once the model is completed.

# OVERALL IMPACT/INTENT

Modeling capabilities are critical to the NFRMPO long range regional transportation planning efforts and transportation improvement implementation. These essential capabilities contribute to the success of the travel demand projections, future scenarios based on policy direction, conformity determinations, and support of local planning efforts both long range and immediate developments.

- 1. Travel model runs for FY2018-2021 TIP based on the adopted 2040 RTP
- 2. Updates to 2040 Land Use Allocation and 2040 Four Step Mode Choice models, as necessary
- 3. Training of additional NFRMPO staff to run the models
- 4. Assistance to local communities and CDPHE with travel model runs as needed for Air Quality Conformity
- 5. Development of a RFP for the 2045 Model update

# PERSON/WEEKS:

25

# <u>2017 BUDGET</u>:

| Personnel    | \$57,500 |
|--------------|----------|
| Other Direct | 3,800    |
| Indirect     | 8,457    |
| Total        | \$69,757 |

# 2017 DISTRIBUTION

| Federal              |              |
|----------------------|--------------|
| CPG (82.79%)         | \$53,613     |
| Local match (17.21%) | 11,144       |
| CDPHE                | <u>5,000</u> |
| Total                | \$69,757     |

| Out of State Travel | 0            |
|---------------------|--------------|
| Consultant          | 0            |
| Other               | <u>3,800</u> |
| Total               | \$3,800      |

## 2.4 LOCAL TRANSPORTATION PLAN

## **OBJECTIVE**

This work task makes funds available to small local governments for development of transportation plans. Many small local governments within the NFRMPO have lacked resources to prepare transportation plans and this allows funding and NFRMPO staff support in the development of those plans.

## **METHOD**

The NFRMPO acts as a pass through organization providing local government(s) funds to hire consultants to prepare local transportation plans. The local government desiring to use these funds is responsible for directing the content and issues to be addressed within the plan. NFRMPO staff provides assistance to the local government and acts as a resource during the expenditure of federal funds on the plan.

## OVERALL IMPACT/INTENT

These plans are intended to assist small local governments in transportation planning at the local level making the members more engaged at the regional level.

- 1. Attendance at Steering Committee meetings
- 2. Reviews of draft documents
- 3. Review of final document
- 4. Incorporation of plan in future NFRMPO planning process

# FY 2017

PERSON/WEEKS: 5

# <u>2017 BUDGET</u>:

| Personnel    | \$11,500     |
|--------------|--------------|
| Other Direct | 10,500       |
| Indirect     | <u>1,691</u> |
| Total        | \$23,691     |

# 2017 DISTRIBUTION

| Federal              |              |
|----------------------|--------------|
| CPG (82.79%)         | \$19,614     |
| Local match (17.21%) | <u>4,077</u> |
| Total                | \$23,691     |

| Out of State Travel | 0        |
|---------------------|----------|
| Consultant          | 10,500   |
| Other               | 0        |
| Total               | \$10,500 |

### 2.5 FREIGHT PLAN

## **OBJECTIVE**

This Work Task allows for the development of a NFRMPO regional freight plan, Freight Northern Colorado (FNC), aligning it with the State of Colorado Freight Plan and the FAST Act. FNC will collect data on freight movements, freight modes, and freight commodities when possible. Future RTPs will incorporate freight performance measures.

### **METHOD**

NFRMPO staff will collect data on freight movements, freight corridors/truck routes, and movements on the freight railroads, as available. Staff will also identify freight stakeholders and coordinate with CDOT, DRCOG, the Pike Peak Area Council of Governments (PPACG), and Pueblo Area Council of Governments (PACOG) on Freight movements along the I-25 corridor.

## OVERALL IMPACT/INTENT

This Work Task develops FNC which may be used for future FASTLANE applications and requests for freight improvements by CDOT using allocated funding. It will identify freight projects to move into implementation in the TIP and sets the freight funding priorities for the region. This is the second year of a two year task.

- 1. Commodity Data, as available
- 2. Freight Priorities
- 3. Freight Committee minutes
- 4. Completed Freight Northern Colorado (FNC) Plan
- 5. FNC webpage

PERSON/WEEKS: 44

# <u>2017 BUDGET</u>:

| Personnel    | \$101,200 |
|--------------|-----------|
| Other Direct | 5,925     |
| Indirect     | 14,885    |
| Total        | \$122,010 |

# 2017 DISTRIBUTION

| Federal              |           |
|----------------------|-----------|
| STP Metro (82.79%)   | \$99,865  |
| Local match (17.21%) | 22,145    |
| Total                | \$122,010 |

| Out of State Travel | 3,500        |
|---------------------|--------------|
| Consultant          | 0            |
| Other               | <u>2,425</u> |
| Total               | \$5,925      |

# 2.6 PLANNING COUNCIL AND TRANSPORTATION ADVISORY COMMITTEE (TAC) SUPPORT

# **OBJECTIVE**

This task manages the NFRMPO Council functions and meetings according to Council policies. This task also covers the development of the NFRMPO UPWP.

### **METHOD**

The NFRMPO staff schedules and posts the required public notices for all Council business meetings. NFRMPO staff also oversees, supports, and documents the elected official transportation funding decision making using Council approved policies, Robert Rules of Order, and Colorado Statutes for local governments. The NFRMPO also schedules and posts the meetings for Planning Council Subcommittees and the TAC.

## OVERALL IMPACT/INTENT

This work task ensures that the Council undertakes their activities according to Colorado law, the Articles of Association and council policies. This work tasks ensures an open and transparent transportation planning process for the North Front Range communities and residents.

- 1. Council and TAC Packets and Minutes
- 2. Council Resolutions
- 3. Council Calendar
- 4. Council and TAC Rosters
- 5. Meeting announcements
- 6. Website postings
- 7. Updated Articles of Association as needed
- 8. Miscellaneous NFRMPO correspondence

PERSON/WEEKS: 26

# <u>2017 BUDGET</u>:

| Personnel    | \$59,800     |
|--------------|--------------|
| Other Direct | 8,250        |
| Indirect     | <u>8,796</u> |
| Total        | \$76,846     |

# 2017 DISTRIBUTION

| Federal              |          |
|----------------------|----------|
| CPG (82.79%)         | \$63,620 |
| Local match (17.21%) | 13,226   |
| Total                | \$76,846 |

| Out of State Travel | 0            |
|---------------------|--------------|
| Consultant          | 0            |
| Other               | <u>8,250</u> |
| Total               | \$8,250      |

## 2.7 UNIFIED PLANNING WORK PROGRAM (UPWP)

# **OBJECTIVES**

This task develops a NFRMPO UPWP for FY2018, monitors and amends the implementation of the FY2017 UPWP as necessary.

### **METHOD**

Meet with local, State, and Federal officials to review the status of the current and development of the future UPWP. Include special interest topics as identified by CDOT, EPA, FHWA, FTA, or HUD staff. Meet with local technical staff and committee members for input into the work program development.

## OVERALL IMPACT/INTENT

The UPWP is the document which guides the work of NFRMPO staff and any consultants. The work program will address the local, State, and federal priorities for transportation planning.

- 1. FY2017 UPWP amendments as necessary
- 2. FY2018 UPWP
- 3. FY2017 Budget amendments as necessary
- 4. FY2018 Administrative Budget

# PERSON/WEEKS:

10

# <u>2017 BUDGET</u>:

| Personnel    | \$23,000 |
|--------------|----------|
| Other Direct | 1,250    |
| Indirect     | 3,383    |
| Total        | \$27,633 |

# 2017 DISTRIBUTION

| Federal              |              |
|----------------------|--------------|
| CPG (82.79%)         | \$22,877     |
| Local match (17.21%) | <u>4,756</u> |
| Total                | \$27,633     |

| Out of State Travel | 0            |
|---------------------|--------------|
| Consultant          | 0            |
| Other               | <u>1,250</u> |
| Total               | \$1,250      |

## III. PLANNING SERVICES

### 3.1 LOCAL ASSISTANCE

## **OBJECTIVES:**

This task includes NFRMPO's participation in other federal, state, regional, or local transportation studies or activities not incorporated directly in the UPWP. This work task ensures transportation and regional perspectives are considered as part of the local studies.

### **METHOD**

Staff participates in committees, conferences, studies, and meetings relating to transportation and land use or sustainable development. Examples include: Statewide MPO Committee, Statewide Transportation Advisory Committee (STAC), the Regional Air Quality Council (RAQC), Air Quality Control Commission (AQCC), North I-25 Coalition, North Area Transportation Alliance (NATA), and others. Staff also informs member agencies of training available to their staff as well as the Committee Members.

NFRMPO staff also consults with member units of government and responds to information requests from interested organizations, agencies, and individuals regarding transportation data and program needs. NFRMPO publishes and distributes technical data, maps, and brochures to member units of government, non-profit agencies, and the public as required.

# OVERALL IMPACT/INTENT

This task ensures transportation planning in the NFRMPO is regional and coordinated. In addition to providing technical planning assistance, NFRMPO staff gain insight through participation in special studies, committees, conferences, board, and commission meetings.

- 1. Monthly reports to the NFRMPO Council and TAC
- 2. Quarterly lists of training, important legislation, and upcoming meetings for both Technical and Policy Committees included in *On the Move*
- 3. Written comments on other studies as appropriate
- 4. Preparation and distribution of educational brochures, maps, program guidelines transportation materials, etc.
- 5. Public presentations as requested

# FY 2017

PERSON/WEEKS: 25

# <u>2017 BUDGET</u>:

| Personnel    | \$57,500     |
|--------------|--------------|
| Other Direct | 2,700        |
| Indirect     | <u>8,457</u> |
| Total        | \$68,657     |

# 2017 DISTRIBUTION

| Federal              |               |
|----------------------|---------------|
| CPG (82.79%)         | \$52,702      |
| CDPHE                | 5,000         |
| Local match (17.21%) | <u>10,955</u> |
| Total                | \$68,657      |

| Out of State Travel | 2,000   |
|---------------------|---------|
| Consultant          | 0       |
| Other               | _700    |
| Total               | \$2,700 |

### 3.2 OUTREACH/COMMUNICATIONS

## **OBJECTIVES**

This work task provides information and public comment opportunities on NFRMPO transportation activities to interested citizens, elected officials, non-profits, other transportation planning agencies, and local agencies and communities.

### **METHOD**

This task includes the publication of NFRMPO reports including the *Transportation Profile* (in off RTP development years), the quarterly newsletters, educational brochures, and the development and update of the NFRMPO website. The quarterly newsletter contains current information on transportation projects, studies, and activities of NFRMPO, VanGo<sup>TM</sup>, and Mobility activities, and member agencies. The website provides information about the NFRMPO, meeting information, transportation information as well as an information request function. NFRMPO staff provides summaries on the blog and links to recently published articles. The SmartTrips and VanGo<sup>TM</sup> Facebook page provides information on vacant seats and posts notices on upcoming events. NFRMPO and VanGo<sup>TM</sup> also Tweet about upcoming meetings and events. NFRMPO also initiated a Community Remarks<sup>TM</sup> webpage in 2015 to provide an interactive tool for the public to comment on the transportation system and to comment on upcoming meetings and plans.

### OVERALL IMPACT/INTENT

These publications, Blog, and the website educate and improve communication and cooperation between local citizens, elected officials, and local agencies related to transportation issues.

- 1. Updated NFRMPO Website
- 2. Four (4) newsletters
- 3. Website, Blog, Twitter, and Facebook updates
- 4. Community Remarks<sup>TM</sup> page
- 5. Air Quality outreach including marketing buys

PERSON/WEEKS: 52

# <u>2017 BUDGET</u>:

| Personnel    | \$119,600     |
|--------------|---------------|
| Other Direct | 9,780         |
| Indirect     | <u>17,591</u> |
| Total        | \$146,971     |

# 2017 DISTRIBUTION

| Federal              |               |
|----------------------|---------------|
| CPG (82.79%)         | \$109,259     |
| Local match (17.21%) | 22,712        |
| CDPHE                | <u>15,000</u> |
| Total                | \$146,971     |

| Consultant         | 5,000   |
|--------------------|---------|
| Other <b>Total</b> | \$9,780 |

## IV. PLAN IMPLEMENTATION

## **4.1 PROJECT ASSISTANCE**

## **OBJECTIVES**

This work task provides assistance to local agencies and units of government in completing planning studies and implementing transportation projects and programs NFRMPO region or the State. This assistance includes providing supportive data and analysis, serving on planning and project advisory committees, or managing contracts.

### **METHOD**

NFRMPO staff provides data and analysis and staff resources to various planning studies and projects that include local governments and State level work. This includes, but is not limited to, serving on committees for plan or project development. Staff will continue to support local planning efforts underway. Some of these studies include the North I-25 Corridor Traffic Data Committee, statewide travel demand model, I-25 Incident Management Plan, US 287 Coalition, and US 34 Planning and Environment committees.

## OVERALL IMPACT/INTENT

Providing information and data allows for efficiencies in planning work across the NFRMPO region and State. Participation on committees provides direct input of data and information as well as representing the NFRMPO.

- 1. Final documents include input and data from the NFRMPO participation
- 2. Attendance at meetings
- 3. Memos and other communications
- 4. Data and analysis provided as requested

PERSON/WEEKS: 10

# <u>2017 BUDGET</u>:

| Personnel    |     | \$23,000     |
|--------------|-----|--------------|
| Other Direct |     | 0            |
| Indirect     |     | <u>3,383</u> |
| Tot          | tal | \$26,383     |

# 2017 DISTRIBUTION

| Federal              |              |
|----------------------|--------------|
| CPG (82.79%)         | \$21,842     |
| Local match (17.21%) | <u>4,541</u> |
| Total                | \$26,383     |

| Out of State Travel | 0    |
|---------------------|------|
| Consultant          | 0    |
| Other               | _0   |
| Total               | \$ 0 |

## 4.2 TRANSPORTATION IMPROVEMENT PROGRAM (TIP)

## **OBJECTIVES**

This task prepares, amends, and documents a four-year TIP that conforms to the FAST Act and the Clean Air Act Amendments (CAAA). The TIP documentation ensures compliance with federal, state, and regional requirements regarding financial feasibility, the planning process, and Title VI compliance and EJ Analysis.

### **METHOD**

In cooperation with CDOT and local implementing agencies, the NFRMPO develops a comprehensive TIP for the NFRMPO region that includes transportation projects for all modes. The NFRMPO processes any needed amendments quarterly and monthly administrative changes to the adopted TIP throughout the fiscal year.

NFRMPO analyzes the TIP and any amendments for compliance with Title VI and EJ requirements using GIS and the public involvement process. The NFRMPO processes TIP amendments following the adopted policy procedures and posts them on the NFRMPO website and makes them available at the NFRMPO office during the 30-day review period. NFRMPO posts notices of the development of the TIP on the NFRMPO website for the 30-day public comment period. Each year, in compliance with FAST Act, NFRMPO produces and posts the annual list of obligated projects by December 31.

The NFRMPO is continuing development of an online TIP tool. There are still some options the NFRMPO would like to implement to provide the local communities with the flexibility of entering their own projects and improving the search functions of the database.

## OVERALL IMPACT/INTENT

This task provides for implementation and the use of federal and state funding in compliance with federal and state requirements. This task also fulfills federal requirements for urbanized areas and TMAs.

### **FY 2017 PRODUCTS**

- 1. FY2018 2021 TIP amendments as necessary
- 2. Public Involvement documentation
- 3. EJ Analysis and documentation as necessary
- 4. Annual Listing of Federally Obligated Projects

# FY 2017

# PERSON/WEEKS: 25

# <u>2017 BUDGET</u>:

| Personnel    | \$57,500 |
|--------------|----------|
| Other Direct | 9,925    |
| Indirect     | 8,457    |
| Total        | \$75,882 |

# 2017 DISTRIBUTION

| Federal              |          |
|----------------------|----------|
| STP Metro (82.79%)   | 62,823   |
| Local match (17.21%) | 13,059   |
| Total                | \$75,882 |

| Out of State Travel | 3,500        |
|---------------------|--------------|
| Consultant          | 0            |
| Other               | <u>6,425</u> |
| Total               | \$9,925      |

## **4.3 FEDERAL FUNDS MANAGEMENT**

## **OBJECTIVE**

This task develops and manages federal funds including the Surface Transportation Block Grant (STBG) and Congestion Mitigation and Air Quality (CMAQ).

### **METHOD**

The NFRMPO issues a Call for Projects under this task. The Call for Projects process is developed with full input from the NFRMPO Council and TAC and meets all of the federal requirements for use of the funds.

Once the process is developed and deployed the NFRMPO Council approves projects entered in the TIP for programming. The NFRMPO maintains the federal list of projects and adjusts as funding becomes available after the initial assignment of funds.

## OVERALL IMPACT/INTENT

The intent of the Federal Funds Management task is to facilitate a cooperative, coordinated, efficient and timely use of federal transportation resources.

### 2017 PRODUCTS

- 1. Annual review of projects
- 2. FY2020-2021 Call for Projects
- 3. Inclusion of FY2020 and 2021 Projects in TIP
- 4. Amend list of federally funded projects as needed
- 5. Updated funding as needed

### FY 2017

## PERSON/WEEKS: 10

### **2017 BUDGET**:

# 2017 DISTRIBUTION

| Personnel    | \$23,000 |
|--------------|----------|
| Other Direct | 5,500    |
| Indirect     | 3,383    |
| Total        | \$31,883 |

| Federal              |              |
|----------------------|--------------|
| STP Metro (82.79%)   | 26,396       |
| Local match (17.21%) | <u>5,487</u> |
| Total                | \$31,883     |

| Out of State Travel | 2,000        |
|---------------------|--------------|
| Consultant          | 0            |
| Other               | <u>3,500</u> |
| Total               | \$5,500      |

### **4.4 MOBILITY MANAGEMENT**

## **OBJECTIVE**

This task ensures a consistent and integrated approach to regional mobility management programs, projects, and strategies outlined in the federally mandated NFRMPO Coordinated Public Transit/Human Services Transportation Plan.

## **METHOD**

Staff implements the approved Coordinated Plan (C Plan) projects and programs through the Larimer County and Weld County Mobility Committees established in each county as part of the C Plan goals and strategies. The NFRMPO will seek opportunities for additional collaboration between the two committees to improve regional mobility. Staff will initiate the development of the Coordinated Public Transit/Human Services Transportation Plan, due in December 2017. Staff conducts outreach in each county through presentations and individual meetings with the goal of providing information regarding C Plan programs and transit services in the North Front Range area.

Staff participates in committees, conferences, studies, and meetings that relate to mobility management or regional and/or state transit issues. Examples include: State Coordinating Council, CASTA conferences, Larimer County Senior Transportation Coalition (STC), and others.

Staff also supports Mobility Committee member agencies through production and distribution of outreach materials and responds to information requests from member governments, other agencies and individuals regarding transit information.

# **OVERALL IMPACT/INTENT**

The intent of the Mobility Management Program is improvement of transportation services in the North Front Range region for medical, employment, and other destinations particularly for seniors, people with disabilities, veterans, and low income individuals. This task also helps to coordinate human service related transportation programs and services between agencies to enhance service and maximize available resources.

- 1. Online Resource Guide Maintenance
- 2. Travel Training Program with local agency partners
- 3. Larimer County and Weld County Mobility Committees
- 4. Monthly Milestone Reports
- 5. Outreach materials including Riders Guides and MM program brochure
- 6. Mobility Management Quarterly Newsletter
- 7. 2017 Coordinated Human Services Plan draft.
- 8. Public Outreach Events
- 9. Senior Resource Services Volunteer Driver Program

## <u>FY 2017</u>

## PERSON/WEEKS: 22

## <u>2017 BUDGET</u>:

| Personnel    | \$50,600      |
|--------------|---------------|
| Other Direct | 6,661         |
| Indirect     | <u>17,056</u> |
| Total        | \$74,317      |

## 2017 DISTRIBUTION

| Federal     |               |
|-------------|---------------|
| 5310 (80%)  | \$51,763      |
| Local match | <u>22,554</u> |
| Total       | \$74,317      |

| Out of State Travel | 2,000        |
|---------------------|--------------|
| Consultant          | 600          |
| Other               | <u>4,061</u> |
| Total               | \$6,661      |

#### V. ADMINISTRATION

#### 5.1 PROGRAM MANAGEMENT

#### **OBJECTIVE**

This work task conducts those activities necessary for the efficient operation of NFRMPO and its Committees. This task provides the financial management and oversight of the NFRMPO expenditures and revenues as required by the Council and federal and state regulations. This task also documents work accomplished and funds expended to ensure such expenditures conform to the appropriate regulations.

#### **METHOD**

The NFRMPO conducts this work task in accordance with the adopted Articles of Association, its Project Agreements with CDOT and with the Memorandum of Understanding Responsibilities between NFRMPO and CDOT; a Letter of Agreement between NFRMPO and the City of Fort Collins; grant agreement awards between NFRMPO and CDOT and FTA; and a Funding Agreement between NFRMPO and RTD Funding of Local Transportation Services.

NFRMPO carries out financial transactions in accordance with Council adopted procedures and approved accounting standards. NFRMPO prepares quarterly financial statements for Finance Committee recommendation for Council approval. NFRMPO prepares and files quarterly and annual tax filings and reviews unemployment reports as required.

NFRMPO carries out grant and contracts management including policies, procedures, compliance and data and records management through the grant close-out process. NFRMPO ensures compliance with the general and special grant provisions and all applicable federal statutes, regulations and guidelines. NFRMPO develops and maintains proposals, invoices, expenditure approvals, and other documents related to grant and contract expenditures. NFRMPO prepares reimbursement requests and progress reports for appropriate agencies. Federal and state requirements followed include grant specific requirements, relevant federal regulations and applicable OMB circulars (A-87 State and Local Governments, A-133 Single Audit Act for State and Local Governments and Non-Profit Organizations); applicable statutory and administrative provisions.

NFRMPO prepares and submits billings to CDOT, and Local Agencies. NFRMPO contracts with auditors to conduct annual audits to determine the fiscal integrity of financial transactions and compliance with laws, regulations, and administrative requirements. Staff provides copies of the audits to the Colorado State Auditor's Office, CDOT, Colorado Department of Local Affairs - Division of Local Governments, and Federal Agency Data Collection.

#### OVERALL IMPACT/INTENT

This work task ensures the transportation planning process for the NFRMPO is comprehensive, coordinated, and continuing meeting all state and federal requirements. It also accounts for all activities and expenditures under the UPWP.

#### **2017 PRODUCTS**

- 1. Monthly financial records and quarterly and year-end financial statements
- 2. Annual audit and quarterly and annual tax filings
- 3. Comprehensive Annual Financial Report (CAFR)
- 4. Quarterly and annual petty cash oversight
- 5. CIRSA annual application, CIRSA insurance reporting
- 6. Required oversight of employee payroll and pension benefits
- 7. Required oversight and review of accounts payable and expenses
- 8. Quarterly investment and cash management reports
- 9. Contracts, vouchers, and procurement agreements, and requests for proposals
- 10. Annual indirect cost allocation plan

FY 2017

PERSON/WEEKS: 70

#### **2017 BUDGET**:

| Personnel    | \$161,000 |
|--------------|-----------|
| Other Direct | 0         |
| Indirect     | 23,681    |
| Total        | \$184,681 |

#### 2017 DISTRIBUTION

| Federal              |           |
|----------------------|-----------|
| CPG (82.79%)         | \$152,897 |
| Local match (17.21%) | 31,784    |
| Total                | \$184,681 |

| Out of State Travel | 0        |
|---------------------|----------|
| Consultant          | 0        |
| Other               | <u>0</u> |
| Total               | \$ 0     |

#### 5.2 GRANT REPORTING AND MANAGEMENT

#### **OBJECTIVE**

This task completes the mid-year review financial and budget report. It also completes all of the necessary scope updates and final submissions of grants prior to receiving funding for FASTER grants as well as the follow up paperwork necessary prior to receiving the payment once a vehicle is received.

#### **METHOD**

NFRMPO carries out grant and contracts management including policies, procedures, compliance, and data and records management through the grant close-out process. NFRMPO ensures compliance with the general and special grant provisions and all applicable federal statutes, regulations and guidelines. NFRMPO develops and maintains proposals, invoices, expenditure approvals, and other documents related to grant and contract expenditures. NFRMPO prepares and progress reports for appropriate agencies. Federal and state requirements followed include grant specific requirements, relevant federal regulations and applicable OMB circulars (A-87 State and Local Governments, A-133 Single Audit Act for State and Local Governments and Non-Profit Organizations); applicable statutory and administrative provisions.

Following CDOT, FTA and FHWA policies, the NFRMPO will submit

#### OVERALL IMPACT/INTENT

This work task completes all of the grant reporting and grant management tasks required to remain compliant for CDOT, FHWA, and FTA.

#### 2016 PRODUCTS

- 9. Mid-year Review report and Budget update
- 10. Year-End Budget Report
- 11. Grant Review including monthly billing
- 12. FTA sub-recipient oversight/site visits and database reporting

## FY 2017

PERSON/WEEKS: 5

## <u>2017 BUDGET</u>:

| Personnel    | \$11,500     |
|--------------|--------------|
| Other Direct | 2,000        |
| Indirect     | <u>1,691</u> |
| Total        | \$15,191     |

## 2017 DISTRIBUTION:

| Federal              |          |
|----------------------|----------|
| CPG (82.79%)         | \$12,577 |
| Local match (17.21%) | 2,614    |
| Total                | \$15,191 |

| Out of State Travel | 0            |
|---------------------|--------------|
| Consultant          | 0            |
| Other               | <u>2,000</u> |
| Total               | \$2,000      |

#### **5.3 HUMAN RESOURCES/IT**

#### **OBJECTIVE**

This task manages the NFRMPO human resources functions and implements employment policies for the NFRMPO staff. This task also provides for the creation, management, and confidentiality of the NFRMPO human resource records. This work task also oversees the IT consultant and completes some limited IT set up and maintenance.

#### **METHOD**

Using established and newly created policies and forms, the NFRMPO completes all federal, state, local and insurance forms required to hire, process, provide benefits including unemployment, or terminate an employee. The NFRMPO also completes the annual CIRSA audit to maintain the agency's eligibility for insurance coverage for all activities of the NFRMPO.

NFRMPO staff completes research and equipment orders not covered by the consultant and manages minor IT issues. Provides one source of contact with IT consultant to minimize the number of billable hours and issues that must be resolved by the consultant.

#### OVERALL IMPACT/INTENT

This work task provides for the essential human resources functions for the NFRMPO staff according to federal and Colorado state laws.

Maintained IT equipment is readily available and in good working order for staff use.

#### 2017 PRODUCTS

- 1. Advertisements
- 2. New hire paperwork as needed
- 3. Separation paperwork as needed
- 4. Benefits education and management
- 5. CIRSA Audit paperwork
- 6. Miscellaneous NFRMPO correspondence
- 7. IT inventory and equipment

## <u>FY 2017</u>

PERSON/WEEKS: 27

## <u>2017 BUDGET</u>:

| Personnel    | \$62,100     |
|--------------|--------------|
| Other Direct | 2,000        |
| Indirect     | <u>9,134</u> |
| Total        | \$73,234     |

## 2017 DISTRIBUTION

| Federal              |               |
|----------------------|---------------|
| CPG (82.79%)         | \$60,630      |
| Local match (17.21%) | <u>12,604</u> |
| Total                | \$73,234      |

| Out of State Travel | 0            |
|---------------------|--------------|
| Consultant          | 0            |
| Other               | <u>2,000</u> |
| Total               | \$2,000      |

#### VI. OPERATIONS

#### **6.1 VANPOOL SERVICES**

#### **OBJECTIVES**

This Work Task provides the operation the VanGo<sup>TM</sup> Vanpool Services program to regional commuters, a fare-based, rideshare option for groups of 5-8 passengers.

#### **METHOD**

The VanGo<sup>TM</sup> program operates a fleet of 7-8 passenger minivans that connect Northern Colorado residents to jobs throughout the region and the Denver Metropolitan area. The NFRMPO maintains contractual relationships with the City of Fort Collins, the City of Greeley, and various fleet-related businesses (auto dealers, car washes, gas stations, auto-body shops) to provide a safe-driven, cost-effective ridesharing option.

The passengers of the program pay a monthly fare based on their pick-up and drop-off locations. The fare is derived based on zones to cover the operating expenses of the program (fuel, insurance, maintenance). All volunteer drivers in the program are required to pass an online driver safety test and maintain a clean driving record; staff monitors records through periodic motor vehicle background checks. Each van has a coordinator that records the mileage and passengers and reports back to the NFRMPO monthly for reporting to FTA to provide for funding of the purchase of future vehicles.

#### OVERALL IMPACT/INTENT

The program currently serves employers between the Denver Metropolitan area and will be exploring expanding into Cheyenne, Wyoming and Estes Park. Bustang began July 2015, however, VanGo<sup>TM</sup> will provide a flexible alternative ridesharing option for commuters to reach employers in the Denver-metropolitan area. The FLEX Service to Boulder began January 2016 providing a single seat and fare service between Fort Collins and Boulder. This user-supported program is funded through monthly fares and federal-funding directly related to the number of miles saved (passenger miles) through this ridesharing program.

#### 2017 PRODUCTS

- 1. 75 daily vanpools at 80 percent occupancy
- 2. Business-related accounting support: A/R, A/P, Collections
- 3. Contractual agreements
- 4. Emergency response test
- 5. Annual safety meetings with vanpool passengers
- 6. Annual survey of passengers

## <u>FY 2017</u>

PERSON/WEEKS: 56

## <u>2017 BUDGET</u>:

| Personnel    |       | \$123,200   |
|--------------|-------|-------------|
| Other Direct |       | 800,482     |
| Indirect     |       | 82,060      |
|              | Total | \$1,005,742 |

## 2017 DISTRIBUTION

| FTA Van Sales             | 85,000        |
|---------------------------|---------------|
| FC Sales Tax              | 897           |
| VanGo <sup>TM</sup> Fares | 831,789       |
| VanGo™ Reserves           | <u>88,056</u> |
| Total                     | \$1,005,742   |

| Out of State Travel | 0              |
|---------------------|----------------|
| Consultant          | 89,500         |
| Other               | <u>710,982</u> |
| Total               | \$800,482      |

#### 6.2 VANGO™ MARKETING

#### **OBJECTIVE**

This Work Task allows for the marketing of ridesharing (carpooling, vanpooling, transit and bike) and commuter trip reduction (telecommuting) programs to commuters and employers in an effort to reduce congestion and improve air quality in the region. This objective is guided by the NFRMPO Long Range Transportation Demand Management Plan.

#### **METHOD**

Transportation demand management (TDM) describes the wide range of strategies that make the most efficient use of the transportation system by increasing person-carrying capacity on existing transportation infrastructure. TDM strategies can include promoting alternative modes like transit and increasing vehicle occupancy through ridesharing programs like VanGo<sup>TM</sup>. TDM strategies can facilitate shifting trips from peak-hour congested corridors to off-peak periods or eliminating vehicle trips altogether through a strategy like teleworking.

The SmartTrips<sup>TM</sup> program targets employers through delineated business outreach tactics that include educational collateral, direct sales, online trip-matching services, employee participation tracking and collaborative relationships with other ridesharing agencies. The employer has the ability to quickly introduce our services to the employee as a "benefit" of working there. Employers also have the ability to parse their database of employees for the purpose of individualizing ridesharing services based on the residence and work hours of the employee.

#### OVERALL IMPACT/INTENT

This work task recognizes that in the absence of increased transportation infrastructure funding sources, metropolitan regions across the country are shifting resources to improve the efficiency and people-carrying capacity on our existing/available roadway infrastructure. VanGo<sup>TM</sup> and SmartTrips<sup>TM</sup> programs are federally-required programs for the NFRMPO region dedicated to improving transportation system efficiency while minimizing transportation-related fuel consumption and air pollution. For workers who are unable to drive, VanGo<sup>TM</sup> provides the essential commute trip in a safe, reliable, and economical manner.

#### 2017 PRODUCTS

- 1. Trip-matching
- 2. Direct education and sales
- 3. Updates to Facebook, and Tweets
- 4. Coordination with Transportation Management Associations outside of the NFRMPO area including Boulder, Estes Park, and Cheyenne, WY
- 5. Coordination with transit providers for marketing
- 6. Marketing materials for business outreach
- 7. Customer recruitment and retention tools
- 8. Increased VanGo<sup>TM</sup> vanpools
- 9. Document VanGo<sup>TM</sup> metrics

#### FY 2017

PERSON/WEEKS: 50

#### **2017 BUDGET**:

# Personnel \$110,000 Other Direct 45,555 Indirect 73,268 Total \$228,823

#### 2017 DISTRIBUTION

| VanGo <sup>TM</sup> Fares    | 0             |
|------------------------------|---------------|
| FC Sales Tax                 | 191,417       |
| VanGo <sup>TM</sup> Reserves | <u>37,406</u> |
| Total                        | \$228,823     |

| Out of State Travel | 2,000    |
|---------------------|----------|
| Consultant          | 39,380   |
| Other               | 4,175    |
| Total               | \$45,555 |

#### **6.3 VEHICLE ACQUISITION AND MANAGEMENT**

#### **OBJECTIVE**

This task procures vehicles for ongoing operations and expansion of the VanGo<sup>TM</sup> Vanpool Program providing work travel between the North Front Range and the surrounding urban areas. This work task also inventories and tracks the capital assets of the VanGo<sup>TM</sup> program according to FTA guidelines.

#### **METHOD**

The NFRMPO develops a procurement spreadsheet that details the specifications for the vanpool vehicles and distributes it to eligible bidders as part of the request for bids. The NFRMPO receives the bids and then analyzes the safety ratings, fuel efficiency and lifetime operating costs to select the most cost efficient passenger vehicle that can carry a minimum of seven passengers.

#### OVERALL IMPACT/INTENT

The VanGo<sup>TM</sup> vanpool program removes single occupant vehicles from congested facilities reducing air quality emissions. The program also provides North Front Range residents and employees with reliable, safe, and cost effective transportation to work.

#### **2017 PRODUCTS**

- 1. RFP
- 2. Procurement documentation
- 3. Purchased replacement vehicles
- 4. Purchased expansion vehicles if needed

## FY 2017

## PERSON/WEEKS: 5

## <u>2017 BUDGET</u>:

| Personnel    | \$8,800       |
|--------------|---------------|
| Other Direct | 400,000       |
| Indirect     | <u> 7,327</u> |
| Total        | \$416,127     |

## 2017 DISTRIBUTION

| CO Faster                 | 240,000        |
|---------------------------|----------------|
| VanGo <sup>TM</sup> Fares | 0              |
| FC Sales Tax              | <u>176,127</u> |
| Total                     | \$416,127      |

| Out of State Travel | 0         |
|---------------------|-----------|
| Consultant          | 0         |
| Other               | 400,000   |
| Total               | \$400,000 |

#### 6.4 VANGOTM GRANT MANAGEMENT

#### **OBJECTIVE**

This work task ensures the requisite FTA grant management. This task ensures the proper sales and tracking of the funds from the FTA vans.

#### **METHOD**

NFRMPO staff submits quarterly reports on all open and active FTA grants via the secure TRaMs (Transit Awards Management System) website. The quarterly reports consist of Milestone Status Reports (MSRs) and Federal Financial Reports (FFRs). Quarterly reports are due January 30, April 30, July 30, and October 30.

NFRMPO staff also manages the grants via the TRaMs website. Grant management includes budget revisions, submittal of new grants, required plans and documents, and vehicle inventory, and close-out procedures for completed grants.

When FTA vans are sold for more than \$5,000 the value must be returned to a FTA grant after proper accounting and used for the benefit of the VanGo<sup>TM</sup> program.

#### OVERALL IMPACT/INTENT

FTA grant reporting ensures that the NFRMPO is in compliance with receiving FTA financial assistance, and that FTA funds are used in accordance with specific rules and regulations

#### 2017 PRODUCTS

- 1. Electronic quarterly MSR and FFR reports
- 2. Rolling Stock inventory with proper accounting for sale of FTA Vehicles

## FY2017

PERSON/WEEKS: 2

## <u>2017 BUDGET</u>:

| Personnel    | \$8,800      |
|--------------|--------------|
| Other Direct | 1,200        |
| Indirect     | <u>5,861</u> |
| Total        | \$15,861     |

## 2017 DISTRIBUTION

| VanGo <sup>TM</sup> Fares | 9,189    |
|---------------------------|----------|
| FC Sales Tax              | 6,672    |
| Total                     | \$15,861 |

| Out of State Travel | 1,000   |
|---------------------|---------|
| Consultant          | 0       |
| Other               |         |
| Total               | \$1,200 |

#### 6.5 VANGOTM GRANT REPORTING

#### **OBJECTIVE**

This work task ensures the requisite FTA grant reporting and National Transit Database (NTD) monthly and annual reporting.

#### **METHOD**

#### FTA Grant Reporting

NFRMPO staff will submit quarterly reports on all open and active FTA grants via the secure TEAM (Transportation Electronic Award Management) website. The quarterly reports consist of Milestone Status Reports (MSRs) and Federal Financial Reports (FFRs). Quarterly reports are due January 30, April 30, July 30, and October 30.

NFRMPO staff also manages the grants via the TEAM website. Grant management includes budget revisions, submittal of new grants, required plans and documents, and vehicle inventory, and close-out procedures for completed grants.

#### NTD Monthly and Annual Reporting

VanGo<sup>TM</sup> mileage log and ridership activity data is collected and analyzed to provide monthly reports to NTD. Each report consists of Vehicle Miles Traveled (VMT), Passenger Miles Traveled (PMT), Unlinked Passenger Trips (UPT) and Revenue Vehicle Hours (RVH). A separate monthly safety report is also submitted.

The annual NTD report consists of the same data as noted above, and includes vehicle inventory, financial data, and energy (fuel) consumption, number of employees, maintenance performance, and Federal Funding Allocation demographic data.

#### OVERALL IMPACT/INTENT

FTA grant reporting ensures that the NFRMPO is in compliance with receiving FTA financial assistance, and that FTA funds are used in accordance with specific rules and regulations; and the NTD reporting provides the necessary federal capital funds to acquire vehicles to continue and expand the VanGo<sup>TM</sup> Program.

#### 2017 PRODUCTS

- 1. Electronic quarterly MSR and FFR reports
- 2. Monthly NTD ridership, vehicular, and safety reports
- 3. The Annual NTD report

### FY2017

## PERSON/WEEKS: 12

## <u>2017 BUDGET</u>:

| Personnel    | \$26,400      |
|--------------|---------------|
| Other Direct | 1,000         |
| Indirect     | <u>17,584</u> |
| Total        | \$44,984      |

## 2017 DISTRIBUTION

| VanGo <sup>TM</sup> Fares | 0        |
|---------------------------|----------|
| FC Sales Tax              | 44,984   |
| Total                     | \$44,984 |

| Out of State Travel | 1,000   |
|---------------------|---------|
| Consultant          | 0       |
| Other               | _0      |
| Total               | \$1,000 |

## Appendix A – CDOT Work Tasks

#### <u>US34 PLANNING AND ENVIRONMENTAL LINKAGE (PEL) STUDY (CDOT)</u>

#### **OBJECTIVE**

To develop a long and short-range plan for the US34 Corridor to improve and sustain corridor safety and operational performance between west Loveland and east Greeley, and to enhance the stakeholder cooperation and coordination necessary for the long-term viability of the corridor.

#### **METHOD**

The PEL study will incorporate the previous US34 Corridor Optimization Study and Access Control Plan (ACP) completed in 2003, along with the US34: US287 to Larimer County Road 3 Environmental Assessment (EA) and Finding of No Significant Impacts (FONSI) by updating traffic modeling, safety and geometric improvement recommendations, and NEPA compliant public outreach and environmental review. Only portions of the US34 corridor were studied previously. The US34 PEL is intended to view the corridor holistically throughout the North Front Range area.

The PEL study is will engage the numerous stakeholders to analyze and develop a plan for US34's future by providing a range of prioritized projects to improve the corridor's safety and operational performance.

#### OVERALL IMPACT AND /INTENT

The US34 PEL will direct future safety, mobility and system quality investments throughout the corridor. As an active commuter, tourist, freight, energy and agricultural corridor, guidance is needed to direct limited transportation dollars to the most impactful improvements. This PEL is also expected to assist CDOT and the associated communities with pursuing other unique or emerging funding opportunities.

#### **PRODUCTS**

1. US34 PEL Outcomes

#### **DTD WORK PROGRAM HIGHLIGHTS**

#### Statewide Planning

Statewide Transportation Plan

• Efforts to improve planning products and processes and prepare for the next Statewide and Regional Transportation Plans. Efforts include outreach to stakeholders, lessons learned assessment of previous planning cycle, review of best practices in other states, identification of "early action items" in plan development process, and development of recommendations for improvements to planning process and products.

#### Transportation Matters Outreach

 Kick off of annual outreach effort with key stakeholders to report on progress, obtain feedback, highlight key CDOT initiatives, and raise awareness of transportation needs and issues.

#### RoadX and Planning Coordination

 Planning activities related to RoadX initiative and technology in transportation, including analysis of implications of technology on transportation system needs, development of policy, and processes for incorporation of new technologies into projects and processes.

#### Freight Planning

Multimodal Freight Plan / State Freight and Passenger Rail Plan

• In partnership with the Freight Advisory Council and other planning partners, development of the new Multimodal Freight Plan and updated State Freight and Passenger Rail Plan. The development of both plans will be jointly led by the Division of Transportation Development (DTD) and Division of Transit & Rail (DTR).

#### Truck Parking Study

• Update to 2007 Truck Parking Study and Guide to identify current truck parking needs, and improve information on truck parking availability.

#### Bicycle and Pedestrian Planning

Non-Motorized Monitoring Program

Completion of the Non-Motorized Monitoring Program Strategic Plan, and expansion
of program through purchase of additional counters, possible acquisition of external
data set ("Big Data") and enhanced analysis to improve information on bicycle and
pedestrian use of the transportation system.

#### Bike/Ped Facilities Inventory Pilot

 Completion of Region 2 pilot to inventory all bike/ped assets on or adjacent to the State Highway System, and deployment of inventory effort to the other CDOT Regions. The completed inventory will provide significantly better data on the location and condition of bike/ped assets, improving CDOT's ability to understand needs and prioritize bike/ped investments.

#### **Transportation Program Development**

10-Year Development Program

• Development of integrated 10-year program of major investment priorities across the state, based upon planning partner input and priorities established through the transportation planning process, including MPO Plans and Regional Transportation Plans.

Long Range Revenue Projections and Program Distribution

• Development of updated long-range revenue projections, and Program Distribution. Program Distribution outlines the estimated assignment of revenues to different assets and programs over a 20+ year timeframe. The Program Distribution process is led by the Division of Accounting and Finance and the Division of Transportation Development, and will include extensive planning partner participation.

## Appendix B – Budget Amendments

Table 5: 2017 Budget Amendments

| Funding                         | As          | Amendment | Amendment | Amendment | Cumulative  |
|---------------------------------|-------------|-----------|-----------|-----------|-------------|
| Source                          | Adopted     | 1         | 2         | 3         |             |
| CPG                             | 691,558     |           |           |           | \$691,558   |
| STP Metro<br>Matched            | \$208,254   |           |           |           | \$208,254   |
| FTA 5310                        | \$51,686    |           |           |           | \$51,686    |
| Air Quality<br>Funds            | \$25,000    |           |           |           | \$25,000    |
| Local                           | \$211,968   |           |           |           | \$211,968   |
|                                 |             |           |           |           | 0           |
| FTA Van<br>Sales                | \$85,000    |           |           |           | \$85,000    |
| VanGo <sup>TM</sup><br>Fares    | \$831,789   |           |           |           | \$831,789   |
| Faster                          | \$240,000   |           |           |           | \$240,000   |
| FC Sales<br>Tax                 | \$418,759   |           |           |           | \$418,759   |
| VanGo <sup>TM</sup><br>Reserves | \$37,406    |           |           |           | \$37,406    |
| Total FY<br>2016                | \$2,801,420 |           |           |           | \$2,801,420 |

## NFRMPO TRANSPORTATION ADVISORY COMMITTEE (TAC)

**Dawn Anderson, Chair** City of Evans

Dennis Wagner, Vice-Chair Town of Windsor

Eric Bracke, Past Chair City of Greeley

Jeff Bailey City of Loveland

Stephanie Brothers Town of Berthoud

Gary Carsten Town of Eaton

John Franklin Town of Johnstown

Eric Fuhrman Town of Timnath

John Holdren Town of Severance

Seth Hyberger Town of Milliken

Janet Lundquist Weld County

Suzette Mallette Larimer County

Karen Schneiders CDOT

Martina Wilkinson City of Fort Collins

Christopher Barnes\* COLT

Amanda Brimmer\* RAQC

Will Jones\* GET

Kurt Ravenschlag\* Transfort

Gary Thomas\* SAINT

Various\* NoCo Bike & Ped Collaborative

\*Non-voting members

DISCUSSION ITEM: 2015 CMP Annual Report

## AGENDA ITEM SUMMARY (AIS)

North Front Range Transportation & Air Quality Technical Advisory Committee (TAC)



| Meeting Date             | Agenda Item                                   | Submitted By                  |  |  |  |
|--------------------------|---|-------------------------------|--|--|--|
| May 18, 2016             | Draft 2015 CMP Annual Report                  | Medora Kealy<br>Aaron Buckley |  |  |  |
| Objective/Request Action |   |                               |  |  |  |
| To provide TAC with      | □ Report □ Work Session □ Discussion □ Action |                               |  |  |  |
| Voy Doints               |   |                               |  |  |  |

#### Key Points

- Reports on the six congested-related performance measures from the 2040 Regional Transportation Plan (RTP).
- Measures congestion on Regionally Significant Corridors (RSCs) in the NFRMPO region.
- Provides context to congestion using population, employment, transit ridership, crashes, and other data points which impact the regional transportation system.
- Data sources include INRIX travel time and volume data set, transit agencies, CDOT vehicle crash data, Fort Collins vehicle travel time collectors, and the NFRMPO 2040 Regional Travel Demand Model (RTDM).
- Staff intends to bring the CMP annual report to TAC for Action in June.

#### Committee Discussion

This is the second time TAC has discussed the 2015 CMP Annual Report.

#### Supporting Information

On May 5<sup>th</sup> TAC received a memo regarding Alternative Thresholds and Measures of Travel Time Reliability. Staff received feedback on the thresholds and measures to be presented in the 2015 CMP Annual Report. Staff recommends reporting the Travel Time Index (TTI) at the 2.5 threshold, as this is the target adopted in the 2040 RTP. Staff recommends supplementing the TTI with an analysis of the Planning Time Index (PTI) at the threshold set by CDOT (1.08 or lower on 90% or greater of non-Interstate NHS centerline miles and 1.25 or lower on 90% or greater of Interstate centerline miles).

Federal legislation requires urbanized areas with over 200,000 residents have a Congestion Management Process (CMP) which systematically addresses congestion through the use of travel demand reduction and operational management strategies. Federal regulations require the CMP to establish performance measures for the multi-modal transportation system, define congestion management objectives, evaluate the efficiency and effectiveness of implemented actions, evaluate anticipated performance of congestion management strategies, and to implement a periodic assessment of the effectiveness of strategies through the established performance measures. The annual report provides the periodic assessment of performance measures as required by federal regulations.

#### Advantages

- Provides a systematic analysis of congestion on all RSCs.
- Analysis will inform regional priorities in the RTP and project selection for the federal funding and the TIP.

#### Disadvantages

Not having an Annual Report means the NFRMPO is not meeting federal reporting requirements.

#### Analysis/Recommendation

Staff requests TAC members provide feedback on the draft 2015 CMP Annual Report content.

#### Attachments

Draft 2015 CMP Annual Report Fact Sheet

Rev. 9/17/2014

## DRAFT 2015 Congestion Management Process Annual Report Fact Sheet



### What is the CMP Annual Report?

The Congestion Management Process (CMP) Annual Report examines congestion on the Regionally Significant Corridors (RSCs) in the NFRMPO region for 2014 and 2015. The report provides baselines and trends for the performance measures related to congestion identified in the 2040 Regional Transportation Plan (RTP), which are referred to as the CMP Performance Measures. The report also includes the elements outlined in the 2015 Congestion Management Process.

#### What is congestion?

Congestion occurs when there are too many people and/or vehicles attempting to use the same facility at the same time. Congestion results in slower travel times, which decreases the quality of the transportation user's experience and often increases vehicle crashes.

#### **CMP Performance Measures**

#### **Travel Time Index (TTI)**



The travel time index (TTI) indicates how much longer it takes to travel a road segment during peak travel periods compared with free-flow conditions. For example, a TTI of 1.3 means travel time is 30% longer during peak periods than during free-flow.

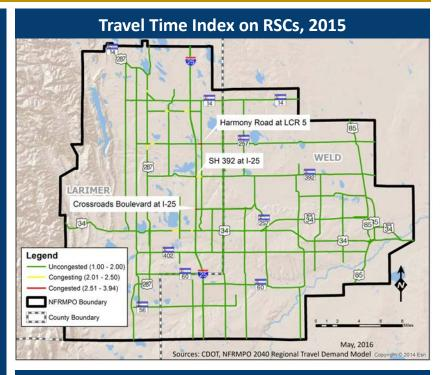
The NFRMPO target for this performance measure is maintaining at least 80% of RSCs with a TTI of 2.5 or lower. The target is considered attainable.

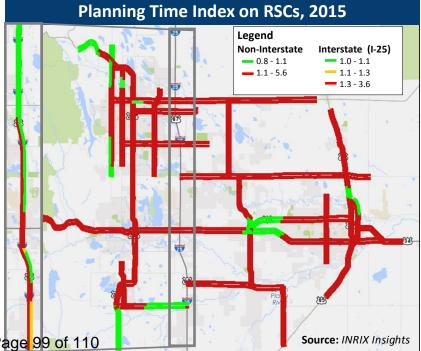
To supplement this analysis, data is presented for the more aspirational target set by the Colorado Department of Transportation (CDOT) for the Planning Time Index (PTI). The PTI assesses travel time reliability by comparing the 95th percentile travel time during the peak period to free-flow conditions. The CDOT target is 1.08 PTI or lower on 90% or greater of non-Interstate NHS centerline miles and 1.25 PTI or lower on 90% or greater of Interstate centerline miles.

There are three sources of data for the TTI:

- The 2040 Regional Travel Demand Model (RTDM) provides modeled data. In 2012, one RSC road segment had a TTI above 2.5, and 99.99% of RSCs were below 2.5. In 2015, three RSC road segments had a TTI above 2.5, and 99.92% of RSCs were below 2.5. According to the RTDM, the target for this measure is being met.
- INRIX provides real-time probe data that covers 67.7% of the RSC mileage in the region. According to this dataset, none of the RSCs had a TTI above 2.5 in 2014, and one segment of an RSC had a TTI above 2.5 in 2015. This segment is on 35th Ave at US-34 Business in Greeley. According to this analysis, 100% of RSCs met the target in 2014, and 99.9% of RSCs met the target in 2015.

Continued on next page...





#### **CMP Performance Measures**

#### **Travel Time Index (TTI) Continued**

• Vehicle travel time collector systems are maintained by the cities of Fort Collins, Greeley, and Loveland. The Fort Collins system began collecting data in 2014, while the other systems were installed in 2015. All systems are currently being expanded. According to the Fort Collins system, two segments of RSCs had a TTI above 2.5 in 2015, which represents 4.8% of RSCs with data.

There are two sources of data for the PTI:

- According to INRIX data for 2015, 13.0% of RSC road segments met the thresholds of 1.08 PTI or lower on non-Interstates and 1.25 PTI or lower on Interstates. This analysis indicates the region is not meeting the CDOT target of 90% of roadway miles meeting the specified thresholds (See Page 1 for Map of PTI).
- According to the vehicle travel time collector system in the City of Fort Collins, none of the road segments met the thresholds of 1.08 PTI or lower on non-Interstates in 2015 (there is no data for Interstates using this system).



## **Vehicle Miles Traveled (VMT) Growth per Capita**



VMT is the number of miles traveled by vehicles within a specified region, during a specified time period.

The target for this performance measure is a lower increase in regional VMT than the increase in regional population.

There are two sources of data for this measure:

- The 2040 RTDM estimates system-wide VMT increased by 2.5% from 2012 to 2015. Population grew faster over this time period, at 7.3%. VMT growth per capita declined by 4.5%, from 23.6 miles per day per person in 2012 to 22.5 in 2015.
- CDOT provides VMT for state highways, which cover 686 lane miles in the NFRMPO region. From 2010 to 2014, daily VMT per capita increased from 9.8 to 10.1, an increase of 3.9%. According to this data source, the target for this measure is not currently being met.

Sources: 2040 Regional Travel Demand Model, DOLA, CDOT

#### Non-Motorized Facilities per Capita

The total miles of non-motorized facilities per capita indicates the availability of non-motorized transportation options in the region. Increasing the availability of nonmotorized transportation may help to mitigate congestion.

The target for this measure is an increase of at least 2% per capita.

Data for the pedestrian network is available for 2012, and updated data is in the process of being compiled. Data for the bicycle network is available for 2012 and 2014. The number of miles of bicycle facilities in the region increased from 629 miles in 2012 to 664 miles in 2014. As of 2014, there are 1.4 miles of bicycle facilities for every 1,000 people in the region. There was a 1% increase in bicycle facilities per capita from 2012 to 2014. The status for this target is unknown.

Sources: Municipalities, Counties, and CDOT



Fixed-route Revenue Hours per Capita within Service Areas



This performance measure provides an indication of availability of transit service.

The target for this performance measure is a 30% increase.

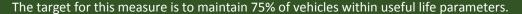
In 2012, across the three fixed-route transit systems in the region, revenue hours per capita was 0.41. In 2015, revenue hours per capita increased to 0.49. Most of that increase can be attributed to Transfort, which experienced a 31.4% increase in revenue hours per capita from 2012 to 2014. Revenue hours per capita increased by 0.3% for COLT over the same time period, and decreased by 1.2% for GET. Systemwide, revenue hours per capita increased 19.7% from 2012 to 2014. The target for this measure is not currently being met.



Source: National Transit Database

## Transit Service Vehicles within Useful Life Parameters Established by FTA

The percentage of transit service vehicles within useful life parameters indicates the maintenance of the public transportation system.



In 2015, 75.0% of vehicles in operation by Transfort, GET, and COLT were within useful life parameters. The percentage of vehicles within useful life is 40.0% for COLT, 75.9% for GET, and 81.1% for Transfort. The target for this threshold is currently being met.



Source: Transit Agencies

Page 100 of 110

#### **CMP Performance Measures**

## Fixed-Route Transit Ridership 2012-2015



## Fixed-route Ridership per Capita within Service Areas



This performance measure indicates use of the fixed-route transit system.

The target for this performance measure is a 10% increase.

In 2012, across the three fixed-route transit systems in the region, ridership per capita was 9.8. In 2015, ridership per capita increased to 11.9. Most of that increase can be attributed to Transfort, which increased from 15.8 trips per capita in 2012 to 20.6 trips per capita in 2014. GET experienced a decrease in ridership, from 5.5 trips per capita in 2012 to 5.1 in 2015. Ridership on COLT decreased from 2.2 trips per capita in 2012 to 2.0 in 2015.

Systemwide, ridership per capita increased 21.0% from 2012 to 2015, which meets the target set for this measure.

Source: National Transit Database

#### **Additional Information**

#### **Major Regional Bottlenecks**

As defined by INRIX, bottlenecks occur when speeds fall below 60% of free flow speed for at least 5 minutes over a stretch of road at least 0.3 miles long. Once speed returns to 60% of free flow speed for more than 10 minutes the bottleneck is considered cleared.

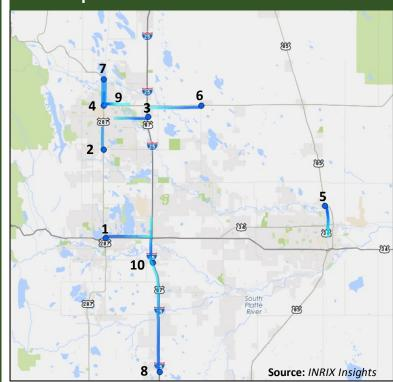
Roadway locations that experience bottlenecks are ranked according to average duration, average max length, and number of occurrences of bottlenecks.

The 10 locations most impacted by bottlenecks in 2015 are displayed in the map. The dark blue circle represents the start of the bottleneck, and the light blue tail represents the average length of the queue behind the bottleneck location.

In 2015, the roadway location most impacted by bottlenecks was US-34 E at CR-29, west of Loveland, CO. In 2014, the roadway location most impacted by bottlenecks was US-34 W at US-287/N Lincoln Ave in Loveland, CO.

Source: INRIX Insights

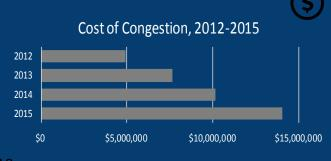
#### Top 10 Bottleneck Locations in 2015



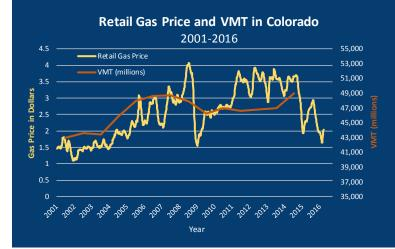
## **Cost of Congestion**

Congestion in the NFRMPO region on RSCs cost users \$4.9 Million in 2012, and the cost increased 186% to \$14.0 Million in 2015. The cost of delay per hour is estimated by the Texas Transportation Institute at \$16.79 for passenger vehicles and \$86.81 for commercial vehicles. The costs per hour were used in each years' calculation without adjusting for inflation. Delay costs are calculated when speeds fall 20 mph or more below average speeds.

Source: INRIX Insights



#### **Additional Information**



#### Gas Prices and VMT

Retail prices for all grades of gasoline in Colorado rose to a high of \$4.08 in 2008, fell sharply in 2009, and hovered between \$2.80 and \$3.80 in 2011— 2013. Gas prices again fell sharply in late 2014, and averaged \$2.41 in 2015.

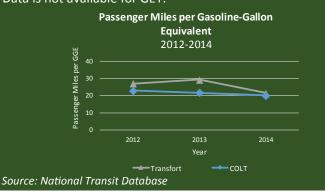
Vehicle Miles Traveled (VMT) in Colorado increased almost every year from 2000 to 2007, fell in 2008 and 2009, fluctuated slightly between 2010 and 2013, and grew 4.3% in 2014.

Sources: U.S. Energy Information Administration, FHWA

#### Transit Passenger Miles per Gallon

Passenger miles per gasoline-gallon equivalent (pmpGGE) measures the per-passenger fuel economy of the fixed-route transit system, and is related to transit system use and fuel efficiency. This measure indicates how many passengers were moved one mile per gallon of fuel. Fuel is measured in gasoline-gallon equivalents (GGE).

From 2012 to 2014, pmpGGE dropped from 27.0 to 21.5 for Transfort, and dropped from 22.9 to 20.0 for COLT. Data is not available for GET.



#### **Transit On-Time Performance**

On time performance is the percentage of time a bus remains on its published schedule. Transit agencies determine the range of time that qualifies as "on-time." The definitions used by the three transit agencies that provide fixed-route service in the region are listed Table 1.

In 2014, on-time performance was 83% for Transfort, 97% for COLT, and 82% for GET. In 2015, on-time performance decreased slightly for both Transfort and COLT to 81% and 96%,

100%

80%

60% 40%

20%

0%

Transit On-Time On-Time **Agency** Minimum Maximum **Transfort** 1 min. early 5 min. late COLT 15 sec. early 5 min. late **GET** 0 min. early 8 min. late

82% 83%

Table 1. Definition of On-Time

respectively, and increased slightly for GET, to 83%.

83% 81%

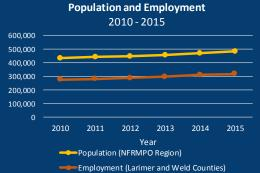
**On Time Performance** 

97% 96%

### **Population and Employment**



Population in the North Front Range region increased 11.0% from 2010 to 2015, with an average growth rate of 2.1% per year. Employment increased 14.4% in Larimer and Weld counties from 2010 to 2015, with an average growth rate of 2.7% per year.



Sources: DOLA, BLS Page 1 of 110

#### **Transfort** COLT **GET** ■ 2014 ■ 2015 Source: Transit Agencies

#### The CMP Annual Report also includes information on:

- Vehicle crashes as an indication of non-recurring congestion
- Programmed and implemented projects
- **Transportation funding**
- Commute mode share



DISCUSSION ITEM: FY2020-2021 Call for Projects



419 Canyon Avenue, Suite 300 Fort Collins, Colorado 80521 (970) 221-6243 (800) 332-0950 (Colorado only) FAX: (970) 416-2406

<u>www.nfrmpo.orq</u> www.smarttrips.org

#### MPO Planning Council

Mayor Pro-Tem Gerry Horak- Chair City of Fort Collins Mayor Kevin Ross- Vice Chair Town of Eaton Jennifer Baker Town of Berthoud City of Evans Town of Garden City Mayor Tom Norton City of Greeley Troy Mellon Larimer County Paula Cochran City of Loveland Mayor Pro-Tem Linda Measner Town of Milliken Mayor Don Brookshire Town of Severance Paul Steinway Town of Timnath Commissioner Sean Conway- Past Chair Weld County Mayor Kristie Melendez Town of Windsor

Chris Colclasure
CDPHE- Air Pollution Control Division
Kathy Gilliland
Transportation Commission

#### MPO Staff

Terri Blackmore
Executive Director
Becky Karasko
Regional Transportation Planning Directo
Renae Steffen
Administrative Director
Crystal Hedberg
Finance and Operations Manager

#### Memorandum

To: NFRMPO Technical Advisory Committee

From: Alex Gordon

Date: May 18, 2016

Re: FY2020-21 Call for Projects

#### Background

The NFRMPO will be conducting a Call for Projects in summer/fall 2016 for Fiscal Years (FY) 2020 and 2021. Based on feedback received from TAC members at the April 20, 2016 TAC meeting, NFRMPO staff proposes the attached project categories for the CMAQ funding. Category names and example project types are taken from FHWA's <u>Interim Program Guidance Under Map-21</u> and were chosen based on projects submitted during previous calls. The four proposed funding target pools and the associated percentage of funding recommended for each are included in the **Action** section of this memo.

For those projects are located or operate entirely within the NFRMPO boundary, a community is eligible to apply for 100 percent of available CMAQ funds. If a project is not completely within the NFRMPO boundary, for example a vehicle which operates outside of the the boundary area, NFRMPO staff proposes the amount of CMAQ funding those communities can apply for be aligned with the percent of each community's land area within the NFRMPO boundary. A table of the percentages of each community's land area within the NFRMPO, DRCOG, and Upper Front Range Transportation Planning Region (TPR) is included on the following page. It is assumed projects benefiting areas outside of the NFRMPO boundary would have those portions of the funding requested from other benefiting funding partners.

Based on this analysis, for those projects not completly within the NFRMPO boundary:

- Larimer County would be eligible to apply for 45.04 percent of total available CMAQ funds
- Weld County would be eligible to apply for 43.66 percent of total available CMAQ funds
- Milliken would be eligible to apply for 91.33 percent of total available CMAQ funds

#### **Action**

NFRMPO staff requests TAC's concurrence with the proposed recommendations for the Call for Projects process.

NFRMPO staff recommends the following targets for the CMAQ funding categories:

- Congestion Reduction and Traffic Flow Improvements (20%)
- Transportation Control Measures and Other Projects (10%)
- Transit Improvements (30%) and Operating Assistance (10%) (40% total)
- Alternative Fuels and Vehicles (30%)

NFRMPO staff also recommends aligning the amount of CMAQ funding available to each community with projects not located or operating entirely within the NFRMPO boundary to be aligned with the percentage of each community's land area within the NFRMPO boundary.

| Jurisdiction   | Percent<br>in NFRMPO | Percent<br>in DRCOG | Percent<br>in Upper Front<br>Range |
|----------------|----------------------|---------------------|------------------------------------|
| Larimer County | 45.04%               | 0%                  | 54.96%                             |
| Weld County    | 43.66%               | 21.78%              | 34.56%                             |
| Berthoud       | 100.00%              | 0.00%               | 0.00%                              |
| Eaton          | 100.00%              | 0.00%               | 0.00%                              |
| Evans          | 100.00%              | 0.00%               | 0.00%                              |
| Fort Collins   | 100.00%              | 0.00%               | 0.00%                              |
| Garden City    | 100.00%              | 0.00%               | 0.00%                              |
| Greeley        | 100.00%              | 0.00%               | 0.00%                              |
| Johnstown      | 100.00%              | 0.00%               | 0.00%                              |
| LaSalle        | 100.00%              | 0.00%               | 0.00%                              |
| Loveland       | 100.00%              | 0.00%               | 0.00%                              |
| Milliken       | 91.33%               | 8.67%               | 0.00%                              |
| Severance      | 100.00%              | 0.00%               | 0.00%                              |
| Timnath        | 100.00%              | 0.00%               | 0.00%                              |
| Windsor        | 100.00%              | 0.00%               | 0.00%                              |

DISCUSSION ITEM: Non-Motorized Plan Update



419 Canyon Avenue, Suite 300 Fort Collins, Colorado 80521 (970) 221-6243 (800) 332-0950 (Colorado only) FAX: (970) 416-2406 www.nfrmpo.org www.smarttrips.org

MPO Planning Council

Mayor Pro-Tem Gerry Horak- Chair City of Fort Collins Mayor Kevin Ross- Vice Chair Jennifer Baker Mayor John Morris City of Evans Town of Garden City Mayor Tom Norton City of Greeley Troy Mellon Commissioner Tom Donnelly Larimer County Paula Cochran Joan Shaffer Mayor Pro-Tem Linda Measner Mayor Don Brookshire Town of Timnath Commissioner Sean Conway- Past Chair Mayor Kristie Melendez Town of Windsor

Chris Colclasure CDPHE- Air Pollution Control Division Kathy Gilliland Transportation Commission

#### MPO Staff

Terri Blackmore
Executive Director
Becky Karasko
Regional Transportation Planning Directo
Renae Steffen
Administrative Director
Crystal Hedberg
Finance and Operations Manager

#### Memorandum

To: NFRMPO Technical Advisory Committee

From: Aaron Buckley

Date: May 18, 2016

Re: Non-Motorized Plan Update

#### **Background**

A draft of the NFRMPO Non-Motorized Plan table of contents is attached for TAC review.

The NFRMPO Non-Motorized plan consists of an update to the 2013 NFRMPO Regional Bike Plan and it will introduce a pedestrian component. This plan will use the adopted performance measures from the NFRMPO's 2040 Regional Transportation Plan and will result in the first comprehensive non-motorized plan for the region.

MPO staff will work with the Northern Colorado Bicycle and Pedestrian Collaborative and other interested parties such as senior groups, local school officials, and pedestrian advocates to steer the completion of the Plan. Staff will also request feedback from TAC on the Plan when a draft is available in late summer. Final adoption of the Non-Motorized Plan is scheduled for December 2016.

#### **Action**

NFRMPO staff is requesting input from TAC members on the table of contents and data collection efforts. Suggestions on additional contacts, resources, or topics are desired.

#### Contents

**Table of Contents** 

Acronym List

**Executive Summary** 

Chapter 1: Introduction

- A. Background
  - What is Non-Motorized Transportation?
  - All Transportation Users are Pedestrians
- B. Purpose/Role
  - Non-Motorized Transportation Plan
  - How to Use this Plan
- C. Vision for Non-Motorized Transportation Plan

#### Chapter 2: Outreach and Data Collection

- A. Public Feedback
  - Survey
  - Public Involvement Events
  - Special Interest Groups
- B. Steering Committee Feedback
- C. NFRMPO Member Communities' Non-Motorized Transportation Plans
- D. Regional Sidewalk and Bike Lane Inventory
- E. Bike and Pedestrian Count Efforts
  - (CSU/Eco-Counter/Larimer/Windsor/Poudre Trail/Etc.)
- F. Non-Motorized Crash Data

#### Chapter 3: Existing Bicycle and Pedestrian Infrastructure

- A. Bicycle Infrastructure by Community
  - Shared Bike/Vehicle Lanes
  - Shoulder Bike Lanes
  - o Protected Bike Lanes
  - o NFRMPO Regional Bicycle Corridor and Route Connections
  - o Non-Motorized Trail Corridors
  - Safe Routes to School
  - Bicycle Amenities
  - Improvements Since NFRMPO Bike Plan 2013
  - Community Standards
- B. Pedestrian Infrastructure by Community
  - o Existing Sidewalks and Crosswalks
  - o Inventories
  - o Connectivity to Transit
  - Pedestrian Amenities
  - Community Pedestrian Infrastructure Standards, Ordinances, and Guidelines
  - ADA Accessibility
    - o Current Infrastructure

#### Chapter 4: Regional Non-Motorized Benefits

#### **Economic Benefits**

- Walk-Up Wake-Up Call
- Walk score and Zillow Connections
- Business Relocations to Walkable/Bikeable Communities
- Walkability/Bikeability and Retail sales

#### Health Impacts

- Asthma
- Obesity and Diabetes

#### **Environmental Benefits**

Air Quality Status as Non-Attainment Area

#### Quality of Life

- Streetscape improvements and studies
- Environmental Justice Areas
- Regional connectivity
- Decreased traffic congestion

## Chapter 5: NFRMPO 2040 Goals, Objectives, Performance Measures, Targets, Visions, and Evaluation

- A. Vision of 2040 Regional Transportation Plan (RTP)
- B. Regional Goals and Objectives from 2040 RTP
  - Goal 1: Foster a transportation system that supports economic development and improves residents' quality of life.
    - o *Objective 1:* Conforms to air quality requirement.
    - o *Objective 2:* Maintain transportation infrastructure and facilities to minimize that need for replacement or rehabilitation.
    - o *Objective 3:* Investment in infrastructure.
  - Goal 2: Provide a transportation system that moves people and goods safely, efficiently, and reliably.
    - o *Objective 4:* Reduce number of severe traffic crashes.
    - o Objective 5: Use the Congestion Management Process (CMP) to reduce congestion.
    - o Objective 6: Reliable travel times.
  - Goal 3: Provide a multi-modal system that improves accessibility and transportation system continuity.
    - o *Objective 7:* Support transportation services for all, including the most vulnerable and transit-dependent populations.
    - o Objective 8: Implement Regional Transit Element, Regional Bicycle Plan, & North I-25 EIS.
    - o Objective 9: Develop infrastructure that supports alternate modes and connectivity.
- C. Regional Performance Measures (PM) and Targets from 2040 RTP
  - PM 1: Air quality conformity tests on plans and programs
    - o Target 1: Passes Conformity
  - PM 2: Number of facility samples with poor surface conditions
    - o Target 2: Reduce by 1%
  - PM 3: Five year rolling average of injury or fatal crashes
    - o Target 3: No increase in crashes

#### • PM 4: Non-motorized facilities per capita

- o Increase by at least 2%
- D. Monitoring and Evaluation

#### Chapter 6: Gap Identification

- A. Bicycle Infrastructure
- B. Pedestrian Infrastructure

#### Chapter 7: Existing Non-Motorized Programs and Policies

- A. Local Interest Group Programs
  - Regional
- B. Community
- C. Education and Safety
- D. Complete Street Policies

#### Chapter 8: Emerging Trends

- A. Wayfinding
- B. Bike/Ped Counters
  - CDOT
  - NFRMPO
  - Local Communities
- C. Complete Street Networks
- D. Pilot Projects
- E. Enhanced Safety

#### Chapter 9: Moving Forward

- A. General Gap Assessment Recommendations
- B. Community Infrastructure Inventory Recommendations
  - Sidewalks
  - Crosswalks
  - Bike Lanes
  - Non-Motorized Trail Corridors
  - ADA Accessibility
  - Amenities
  - Guidance for Developing Transportation Asset Management Programs

#### Chapter 10: Funding

- A. Funding opportunities
  - CIP
  - Regional/TIP
  - State
  - Federal
  - Public Private Partnership
- B. Project Selection and Coordination

#### Appendix

- A. ADA Design Standards
- B. Wayfinding