What We Do

From highways to trails, the NFRMPO is responsible for planning and funding the transportation systems that connect people and places along the North Front Range. Transportation is a major source of air pollutants like ozone and carbon monoxide. The NFRMPO is responsible for meeting state and national air quality standards.



Mobility Coordination

Connecting the disabled and older adult population to activity centers.



Non-Motorized Planning

Connecting the region with a bicycle and pedestrian trail system.



Freight Planning

Planning for the transportation of goods through and across the region.



Regional Transit Planning

Connecting the region through public transportation and vanpooling services.




Congestion Management

Reducing the amount of time vehicles spend on the road.



VanGo™

Providing commuters along the front range with an alternative to driving alone.



North Front Range Metropolitan Planning Organization (NFRMPO)

419 Canyon Avenue Suite 300 Fort Collins, CO 80521

Contact Us

Main Line: (970) 800-9560 VanGo™: (800) 332-0950 Email: staff@nfrmpo.org Fax: (970) 416-2406

Stay Connected

f facebook.com/nfrmpo




© @nfrmpo

nfrmpo.blogspot.com
nfrmpo.org



Metropolitan
Planning
Organization

Regional Transportation and
Air Quality Planning in
Larimer and Weld Counties



Who We Are

The North Front Range Metropolitan Planning Organization (NFRMPO) is a federally designated agency responsible for transportation and air quality planning in Northern Colorado. The map below shows the 13 municipalities and the portions of Weld and Larimer counties within our planning boundary. Do you live within our planning area?

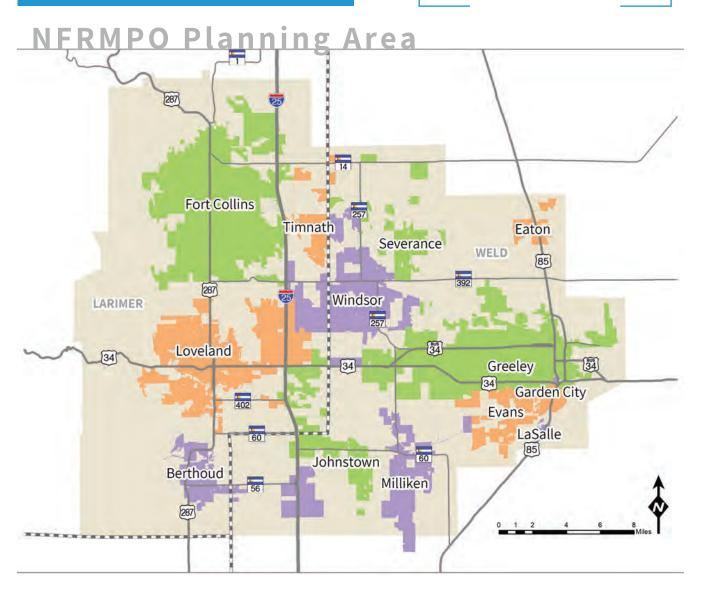
675 square miles

Over 500,000 residents

692 highway lane miles

875 bicycle facility miles

288 fixed-route transit miles



How The NFRMPO Works

Planning Council

Decision-making body for the NFRMPO; includes local elected and state representatives

Technical Advisory Committee

Technical experts from member agencies who advise the Planning Council

Larimer and Weld County Mobility Committees

Human service and transit agencies advising on regional mobility coordination

NFRMPO Staff

Provide planning support, including data collection and analysis

Outside Planning Partners

NoCo Bike and Pedestrian Collaborative Senior Transportation Coalition Member Agency Staff



Unified Planning Work Program (UPWP)

Identifies the transportation planning tasks to be completed over the next two years.



Regional Transportation Plan (RTP)

Sets a 20-year vision for the region's transportation system.



Transportation Improvement Program (TIP)

Lists all surface transportation projects funded with Federal dollars and all regionally significant transportation projects funded with State and Local dollars.



Get Involved

For more information on how to get involved in the NFRMPO planning process, visit us at: https://nfrmpo.org/public-involvement/