

Introduction

North Front Range
Metropolitan
Planning
Organization

Aaron Hull
Mobility Planner

Coordinated Plan

Presentation Overview



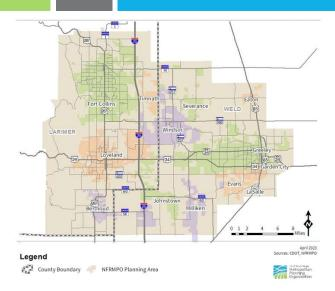
- 1. Introduction
- 2. Presentation Overview
- 3. Background on NFRMPO & Mobility Program
- 4. Background and Overview of the RideNoCo Program, Call Center, & Website
- 5. 2025 Coordinated Plan Background, Demographics, & Transit Availability
- 6. 2025 Coordinated Plan Gaps in Service, Example Strategies, & Discussion
- 7. 2025 Coordinated Plan Next Steps & Public Survey
- 8. Presentation Wrap-Up

3 Coordinated Plan

3

North Front Range Metropolitan Planning Organization (NFRMPO)





- Regional transportation & air quality planning agency
- Formed in 1988 and expanded to current boundaries in 2007
- Over 535,000 people
- Covers about 675 sq. mi.
- Parts of 2 counties and 13 communities
- Greeley Urbanized Area (UZA) & Fort Collins Transportation Management Area (TMA)
- Mobility Program ALL of Weld and Larimer Counties

Coordinated Plan

NFRMPO Mobility Program



- RideNoCo One-Call/One-Click Center
 - Information Hub website & call center
 - MyWayToGo Trip Planning Platform
 - · SchoolPooling tool
 - Data for Planning Processes

Mobility Committees

- Northern Colorado Mobility Committee
 - Larimer County Mobility Committee
 - Weld County Mobility Committee

Subrecipient Program & Technical Assistance

- Connecting partners to State and Federal Funding
- Coordinating service expansions in areas where gaps have been identified

Outreach, Education, and Community Engagement

Planning Efforts

- Coordinated Public Transit/Human Services Transportation Plan
 - Mobility Action Plan (MAP) to guide implementation of Coordinated Plan
 - Updated every 4 years; Currently being updated in 2025
- "Angel Fund" idea for an emergency fund for one-time trips
- Strategize for Multi-Partner Coordination and Transportation Management Organizations services
- Feedback to other NFRMPO Planning Processes





Coordinated Plan

5

5

RideNoCo Program

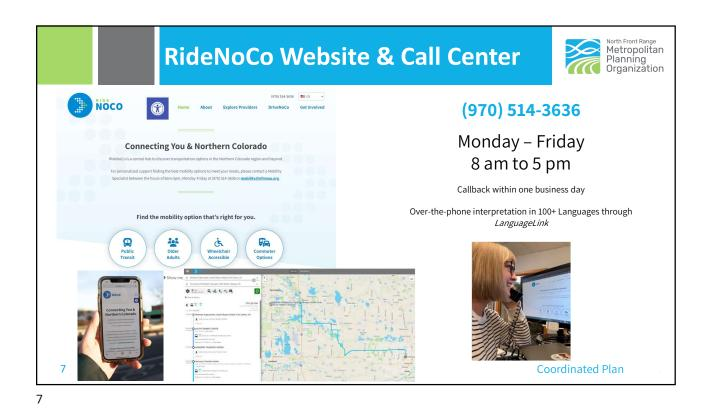


RideNoCo embodies two overarching goals:

- Improving individual mobility for older adults, individuals with disabilities, individuals with a lower income, and people who do not speak English as a first language.
- 2. Improving **regional mobility** through enhanced coordination and collaboration among regional public and private transportation providers, especially in rural areas of Larimer & Weld counties.



6 Coordinated Plan



RideNoCo Call Center & Website Stats Metropolitan Planning Organization Calls/Emails **CALLS** Year **Website Visits** 1,986 3,865 4,968 **Total** 11,591 2025 year to 1,447 date WEBSITE VISITS Calls By County **Coordinated Plan**

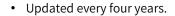
2025 Coordinated Plan Background











- Mobility for older adults, individuals with disabilities, low-income persons, and underserved communities
- Sets up project priorities for the next 5 10 years
- Allows for projects to be funded by FTA §5310 funds
 - Example: RideNoCo program
- Strategic plan for Coordinated Transit (Mobility) in the region
- Four Parts of the Plan:
 - Analyze existing conditions/options;
 - Evaluating socioeconomic and ridership data;
 - Identify mobility gaps; and
 - Strategize improvements Coordinated Plan

9

Older Adult Population (2023 - 2045)



2023 Older Adult Population

Population	Larimer County (all)	Weld County (all)	NFRMPO Region
Total Population	363,561	340,711	549,237
60 and Above	82,228	62,419	91,014
Percent of total population	22.62%	18.32%	16.57%

Source: 2023 ACS

2045 Older Adult Population

Population	Larimer County (all)	Weld County (all)	NFRMPO Region
Total Population	506,604	634,300	906,510
60 and Above	130,155	125,752	163,594
Percent of total population	25.7%	19.8%	18.0%

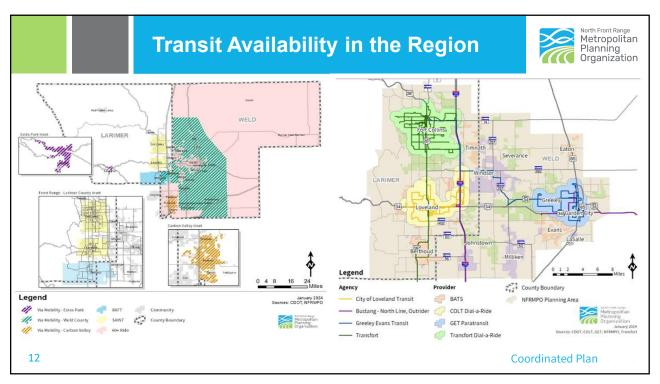
Source: DOLA, NFRMPO LUAM

10

Coordinated Plan

North Front Range Metropolitan Planning Organization **Individuals with Disabilities (2023)** Larimer County (all) | Weld County (all) | NFRMPO Region Population Total **Noninstitutionalized** 360,991 338,632 473,109 **Population Percent with** 10.3% 11.3% 11.0% **Disability Percent Under 18** 4.7% 6% 1% with Disability Percent 18-64 with 16.4 % 18.6% 6% **Disability** Percent 65+ with 59% 74.7% 4% Disability Source: 2023 ACS 11 Coordinated Plan

11



Gaps in Service



- New Neighborhoods not served by transit
- Between communities
- Rural areas need more support
- Affordable transportation
- Funding is very limited, so service is limited
- Awareness/Outreach (RideNoCo, Poudre Express, Bustang, 60+ Ride, United Way, AAA)



13 Coordinated Plan

13

Example Strategies



- The Weld County, Larimer County, and Joint Northern Colorado Mobility Committees
- Technical assistance
 - Vehicle purchases
 - · Grant reporting and writing
 - CDOT grant management
 - · Letters of support
- Rider's Guides and other informational material
- Outreach, Marketing, and Education
- RideNoCo expansion and optimization
 - MyWaytoGo platform
- TDS System



Coordinated Plan

Discussion Questions



- Who needs to be involved in this conservation?
 - Are there any groups or individuals you recommend contacting for this discussion?
- What are the mobility gaps you or your clients have noticed?
- What projects, ideas, and/or strategies would be helpful to address these mobility gaps?
- Any other questions, comments, or suggestions?

15 Coordinated Plan

15

Discussion



Any other questions, comments, or suggestions?

16 Coordinated Plan

What happens next?





- Stakeholders and Public Outreach Ongoing
- Draft the 2025 Coordinated Plan –
 Ongoing to be ready for the June LCMC
 Discussion
- 2025 Coordinated Plan Public Survey March to the end of August 2025
- LCMC Introduction to the 2025 Coordinated Plan – January 28th, 2025
- WCMC Introduction to the 2025 Coordinated Plan – March 25th, 2025
- Planning Council Introduction to the 2025
 Coordinated Plan May 3rd, 2025
- NCMC Introduction to the 2025 Coordinated Plan – May 27th, 2025
- WCMC Discussion June 28th, 2025

- LCMC Discussion July 28th, 2025
- NCMC Discussion August 26th, 2025
- Finalize the 2025 Coordinated Plan September WCMC Adoption
- WCMC Adoption September 29th, 2025
- LCMC Adoption October 27th, 2025
- Planning Council Discussion November 6th, 2025
- NCMC Adoption November 24th, 2025
- Planning Council Adoption December 4th, 2025
- Adopted 2025 Coordinated Plan presentation to TAC – December 2025

Coordinated Plan

17

17

2025 Coordinated Plan Public Survey



2025 Coordinated Plan Public Survey

You can take the 2025 Coordinated Plan Public Survey at the following link: https://arcg.is/1rirDP0 or using the QR code below.



18 Coordinated Plan







Aaron Hull

Mobility Planner ahull@nfrmpo.org (970) 672-0677

2025 Coordinated Plan Public Survey



RideNoCo

8am-5pm, Monday-Friday <u>mobility@nfrmpo.org</u> (970) 514-3636

Lisa Deaton

Mobility Specialist ldeaton@nfrmpo.org (970) 300-1076

RideNoCo Website



Coordinated Plan

20